
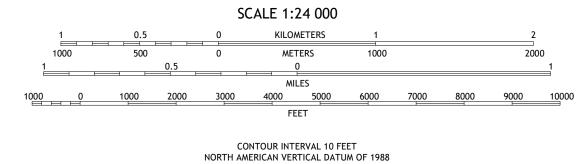


Produced by the United States Geological Survey

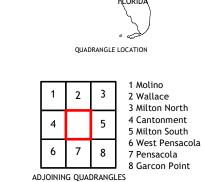


DU

Grid Zone Designati 16R



This map was produced to conform with the National Geospatial Program US Topo Product Standard.



Secondary Hwy -

Interstate Route

Ramp