








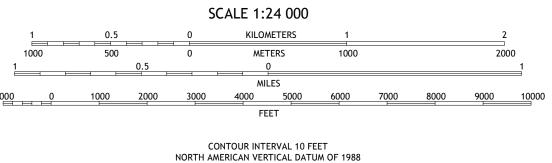
Produced by the United States Geological Survey

North American Datum of 1983 (NAD83)



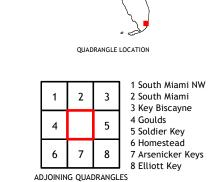
NJ

Grid Zone Designati 17R



This map was produced to conform with the National Geospatial Program US Topo Product Standard, 2011.

A metadata file associated with this product is draft version 0.6.18





PERRINE, FL

2018