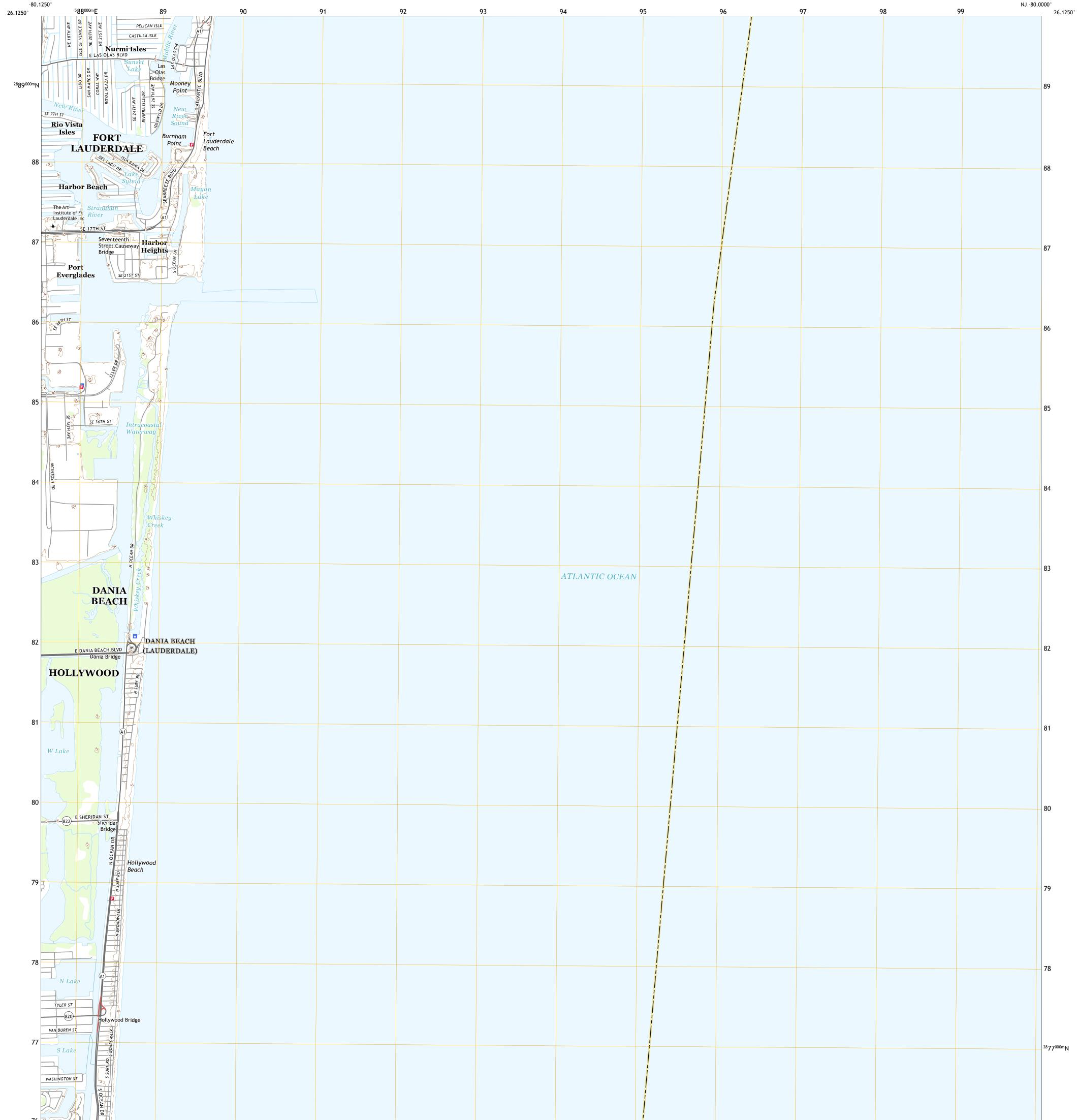



U.S. DEPARTMENT OF THE INTERIOR U.S. GEOLOGICAL SURVEY



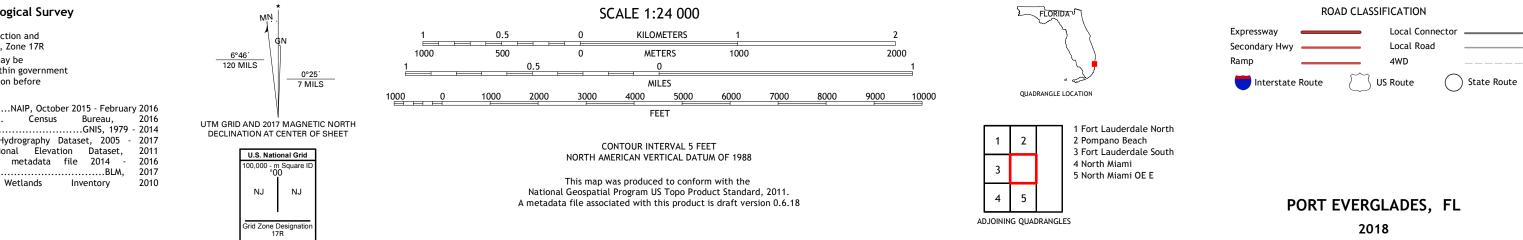
PORT EVERGLADES QUADRANGLE FLORIDA - BROWARD COUNTY 7.5-MINUTE SERIES





Produced by the United States Geological Survey North American Datum of 1983 (NAD83) World Geodetic System of 1984 (WGS84). Projection and 1 000-meter grid:Universal Transverse Mercator, Zone 17R This map is not a legal document. Boundaries may be generalized for this map scale. Private lands within government reservations may not be shown. Obtain permission before entering private lands.

ImageryNAIP, October 2015 - February 2016RoadsU.S. CensusBureau, 2016NamesGNIS, 1979 - 2014HydrographyNational Hydrography Dataset, 2005 - 2017ContoursNational Elevation Dataset, 2011BoundariesMultiple sources; see metadata file 2014 - 2016Public Land Survey SystemBLM, 2017WetlandsInventory 2010



NSN. 7 6 4 3 0 1 6 3 6 1 0 1 0 NGA REF NO. US GS X 2 4 K 3 6 0 2 9