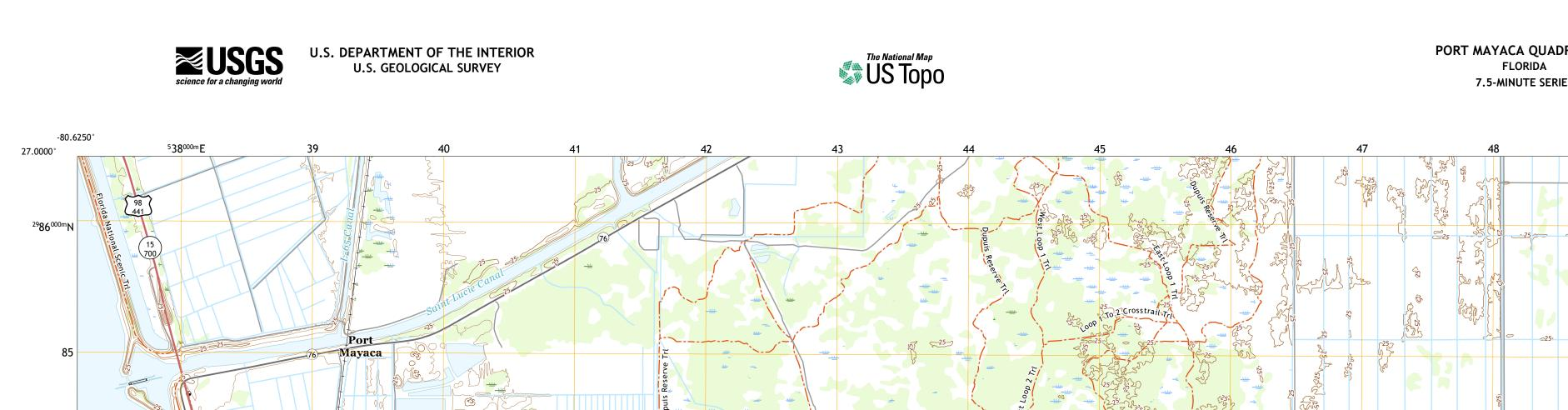
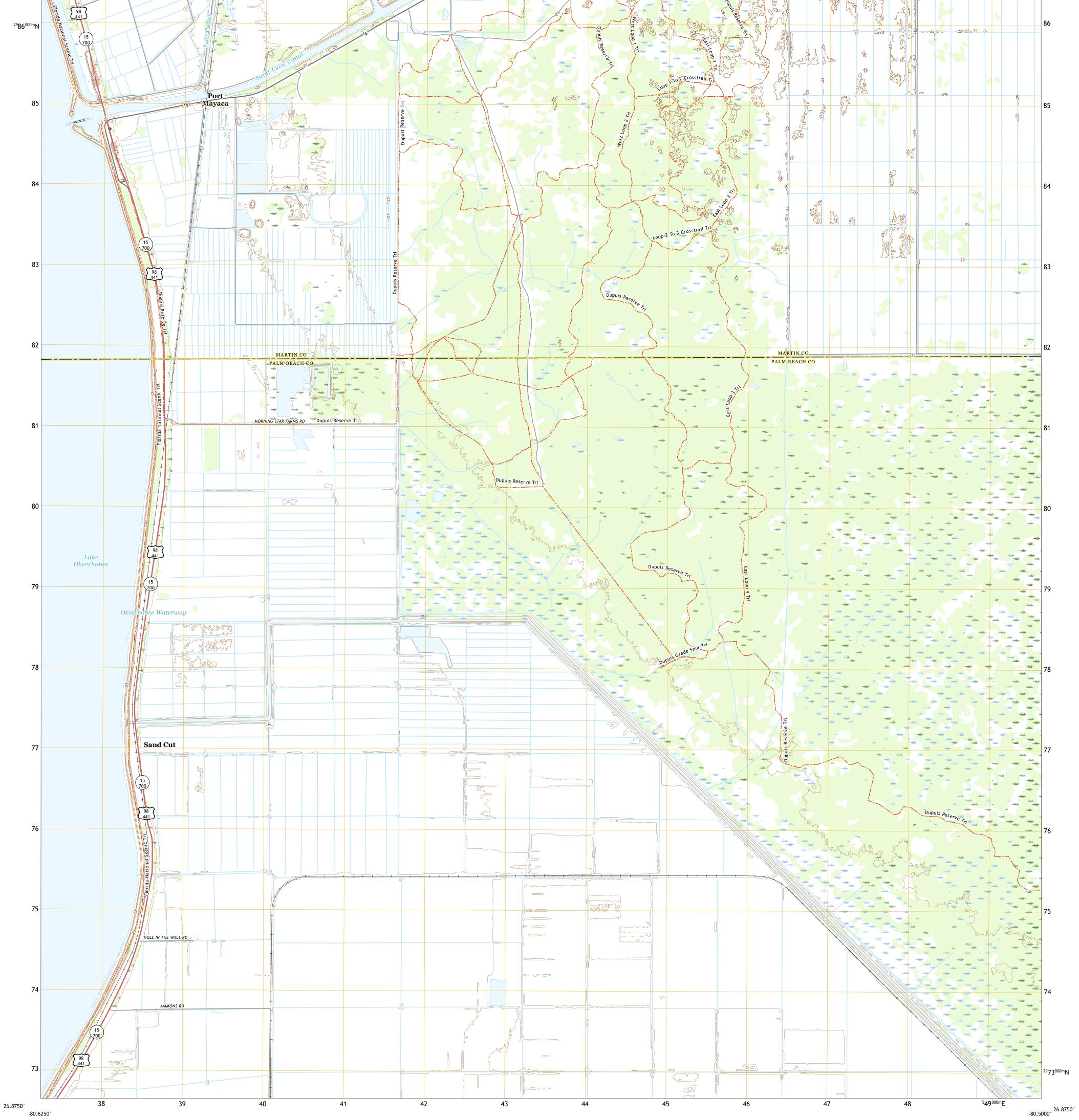

-80.5000°

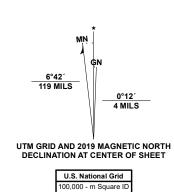
27.0000°



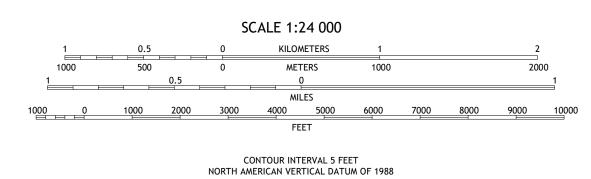




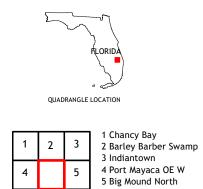
-80.6250°



Grid Zone Designation



This map was produced to conform with the National Geospatial Program US Topo Product Standard.



ADJOINING QUADRANGLES

6 Pahokee 7 Bryant

8 Big Mound South



PORT MAYACA, FL

2021