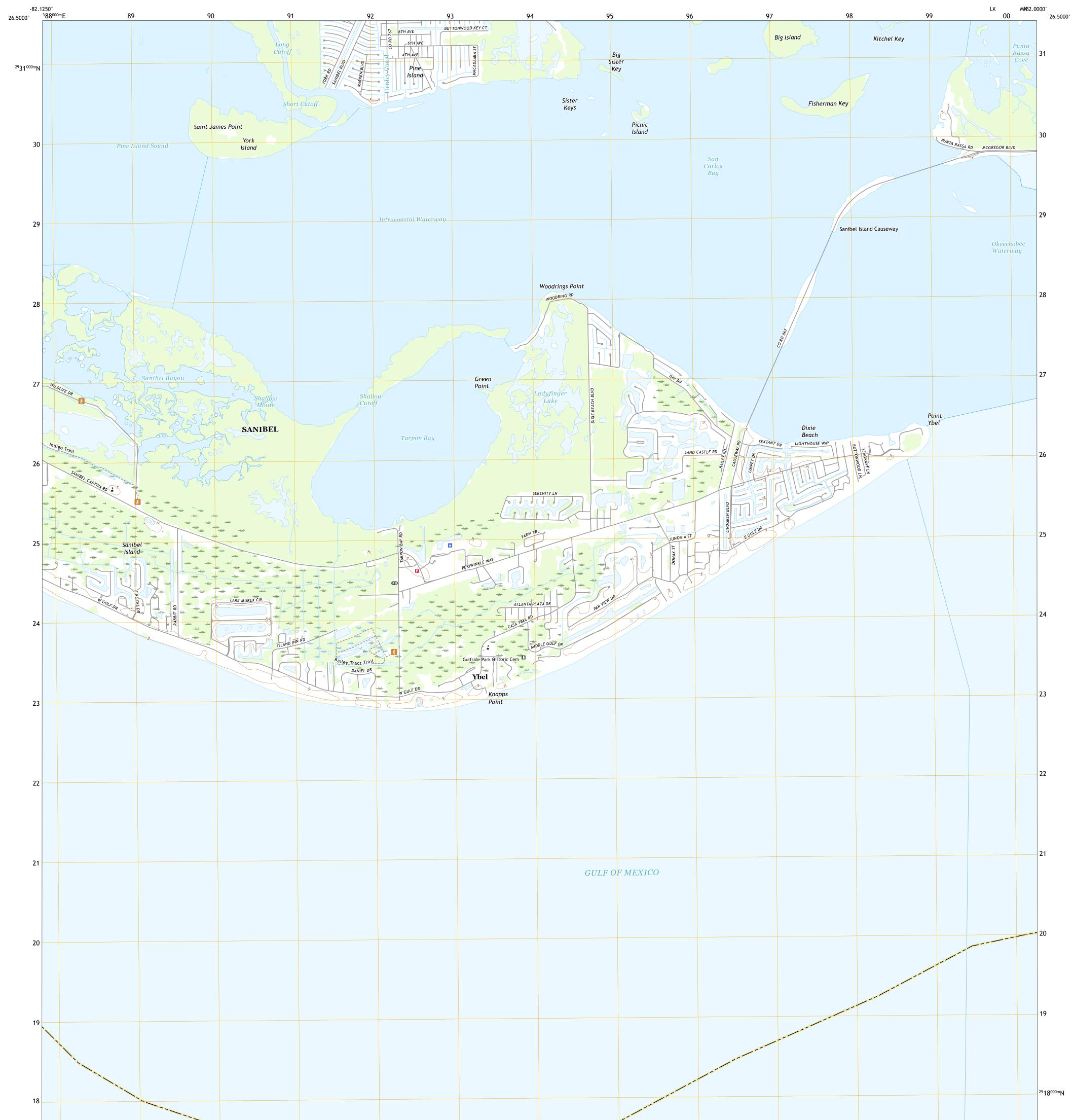



U.S. GEOLOGICAL SURVEY

The National Map US Topo

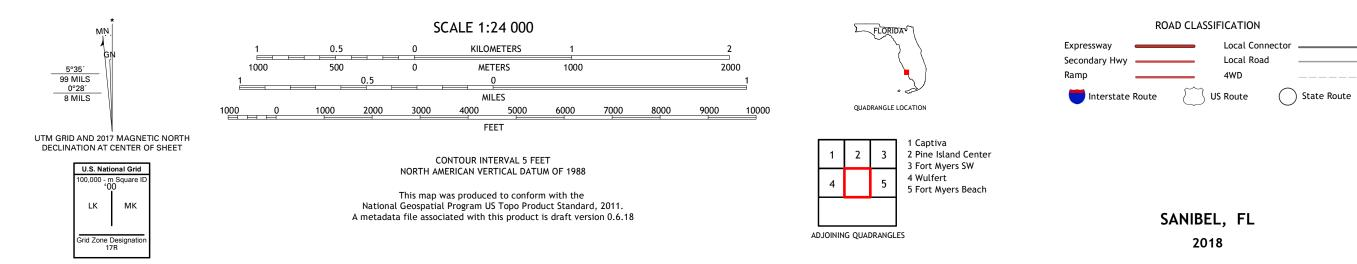
SANIBEL QUADRANGLE FLORIDA - LEE COUNTY 7.5-MINUTE SERIES





Produced by the United States Geological Survey North American Datum of 1983 (NAD83) World Geodetic System of 1984 (WGS84). Projection and 1 000-meter grid:Universal Transverse Mercator, Zone 17R This map is not a legal document. Boundaries may be generalized for this map scale. Private lands within government reservations may not be shown. Obtain permission before entering private lands.

Imagery..... Roads...... Names.....NAIP, August 2015 - February 2016 U.S. Census Bureau, 2016GNIS, 1979 - 2018 Names.......GNN, 1979 - 2018 Hydrography......GNN, 1979 - 2018 Contours......National Hydrography Dataset, 2002 - 2018 Doundaries......Multiple sources; see metadata file 2015 Public Land Survey System......BLM, 2017 Wetlands......BLM, 2017



NSN. 7643016361085 NGA REF NO. US GS X 24 K 39867