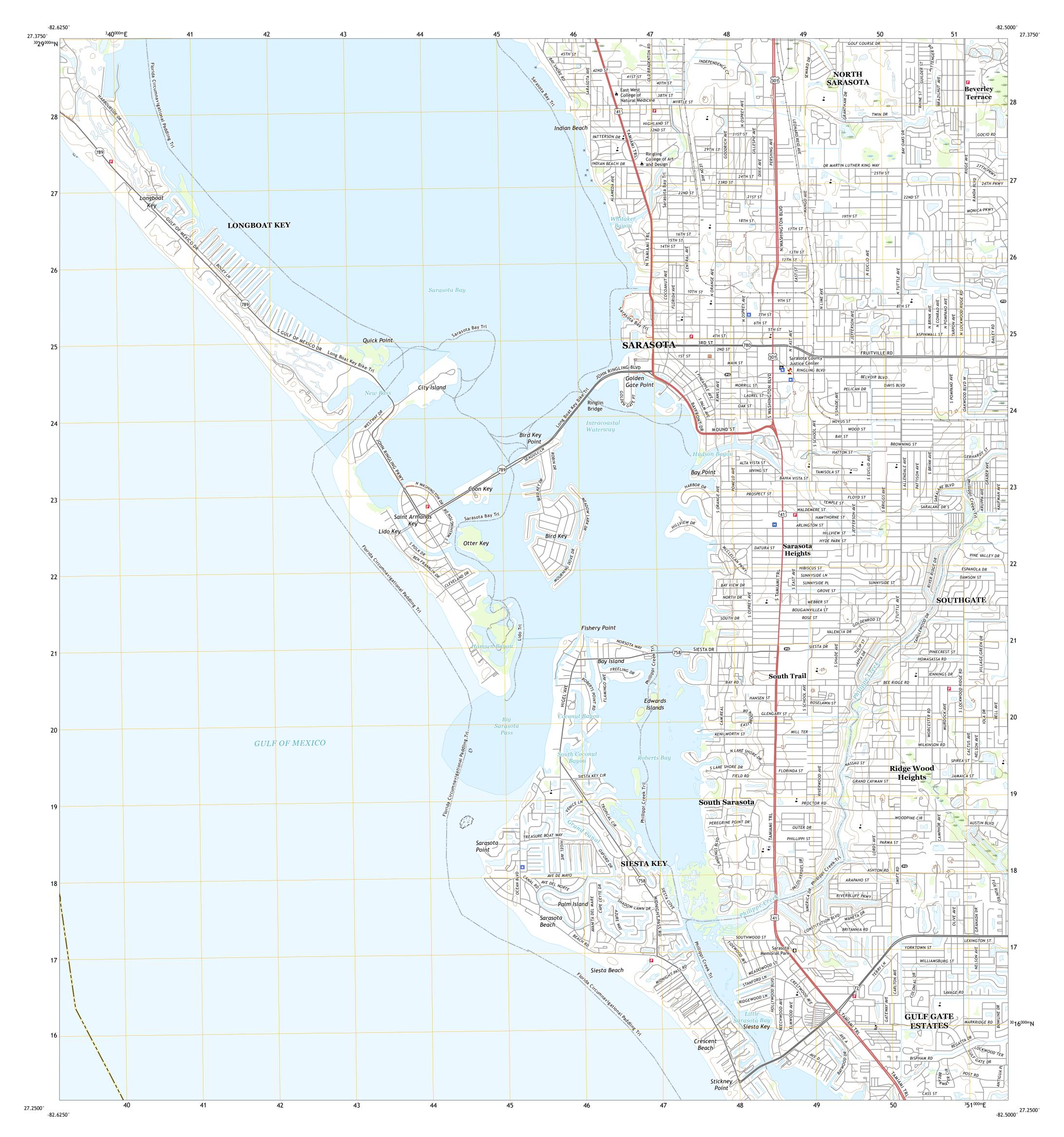

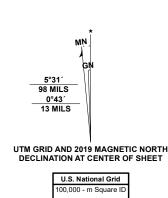


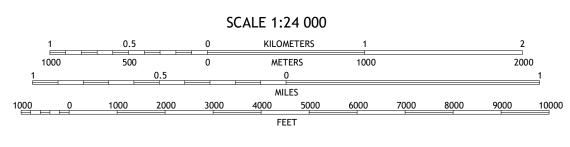
U.S. GEOLOGICAL SURVEY







Grid Zone Designati 17R



CONTOUR INTERVAL 5 FEET

NORTH AMERICAN VERTICAL DATUM OF 1988

This map was produced to conform with the

National Geospatial Program US Topo Product Standard.



ADJOINING QUADRANGLES

5 Bee Ridge

6 Bird Keys

7 Laurel

