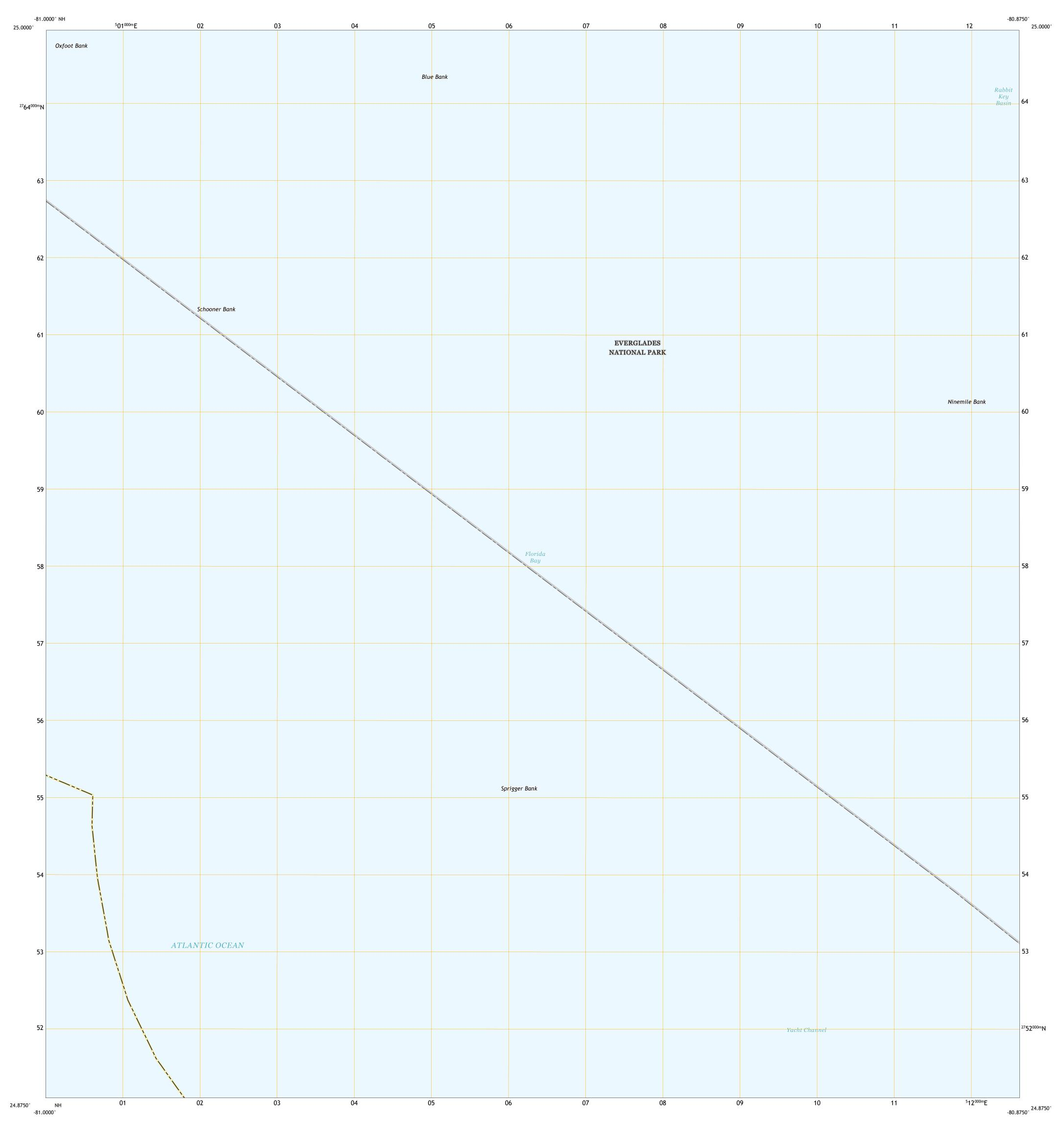
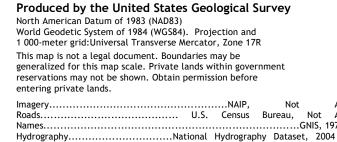
U.S. DEPARTMENT OF THE INTERIOR U.S. GEOLOGICAL SURVEY








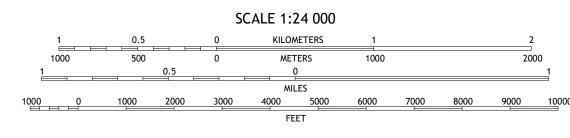
Wetlands....

Hydrography..... Contours.....Mul

...FWS National Wetlands Inventory Not Available



Grid Zone Designation



CONTOURS NOT PRESENT BECAUSE AVAILABLE ELEVATION DATA DO NOT MEET ACCURACY REQUIREMENTS This map was produced to conform with the National Geospatial Program US Topo Product Standard.



4 East Bahia Honda Key NE 5 Buchanan Keys

6 Bamboo Key 7 Grassy Key

8 Long Key

ADJOINING QUADRANGLES



