


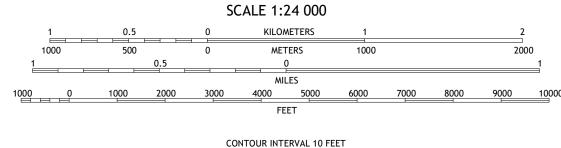


Produced by the United States Geological Survey



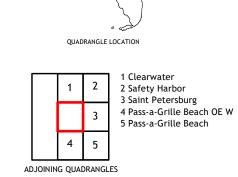
LL

Grid Zone Designati 17R



NORTH AMERICAN VERTICAL DATUM OF 1988

This map was produced to conform with the National Geospatial Program US Topo Product Standard.



ROAD CLASSIFICATION

US Route

Secondary Hwy

Interstate Route

Ramp

Local Connector ——

State Route

Local Road

4WD