

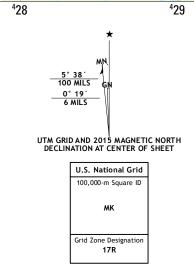
Produced by the United States Geological Survey North American Datum of 1983 (NAD83) World Geodetic System of 1984 (WGS84). Projection and 1 000-meter grid: Universal Transverse Mercator, Zone 17R 10 000-foot ticks: Florida Coordinate System of 1983 (west zone)

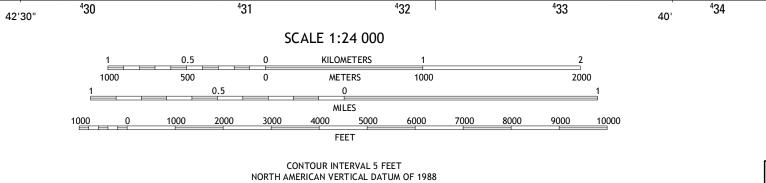
<sup>4</sup>26 740 000 FEET

<sup>4</sup>27

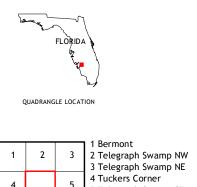
This map is not a legal document. Boundaries may be generalized for this map scale. Private lands within government reservations may not be shown. Obtain permission before entering private lands.

Imagery	NAIP,	June	2013
Roads	HERE, ©	2013 -	2014
Names		GNIS,	2015
HydrographyNational Hydro	graphy D	Dataset,	2013
ContoursNational Ele			
BoundariesMultiple sources; see me	etadata fi	le 1972 -	2015
Public Land Survey System		BLM,	2015





This map was produced to conform with the National Geospatial Program US Topo Product Standard, 2011. A metadata file associated with this product is draft version 0.6.18



8 7 Olga

8 Alva

6 7

ADJOINING QUADRANGLES

5 Telegraph Swamp SE 6 Fort Myers

435



<sup>4</sup>37<sup>000m</sup>E

Local Connector

Local Road

4WD

ROAD CLASSIFICATION

\_

\_\_\_\_

<sup>4</sup>36

Expressway

Ramp

Secondary Hwy



81°37'30"

26°45'

81°45'