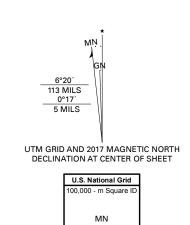


<sup>4</sup>51<sup>000m</sup>E

-81.5000° 29.2500°

29.2500°

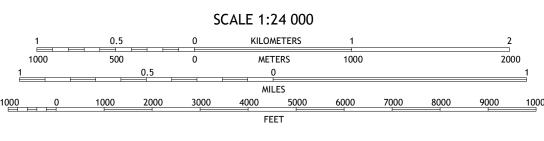
-81.6250°



Grid Zone Designatio 17R

43

44

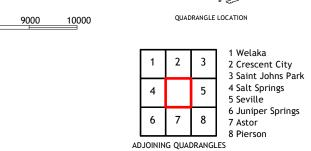


CONTOUR INTERVAL 10 FEET NORTH AMERICAN VERTICAL DATUM OF 1988

This map was produced to conform with the National Geospatial Program US Topo Product Standard, 2011. A metadata file associated with this product is draft version 0.6.18

46

45



47