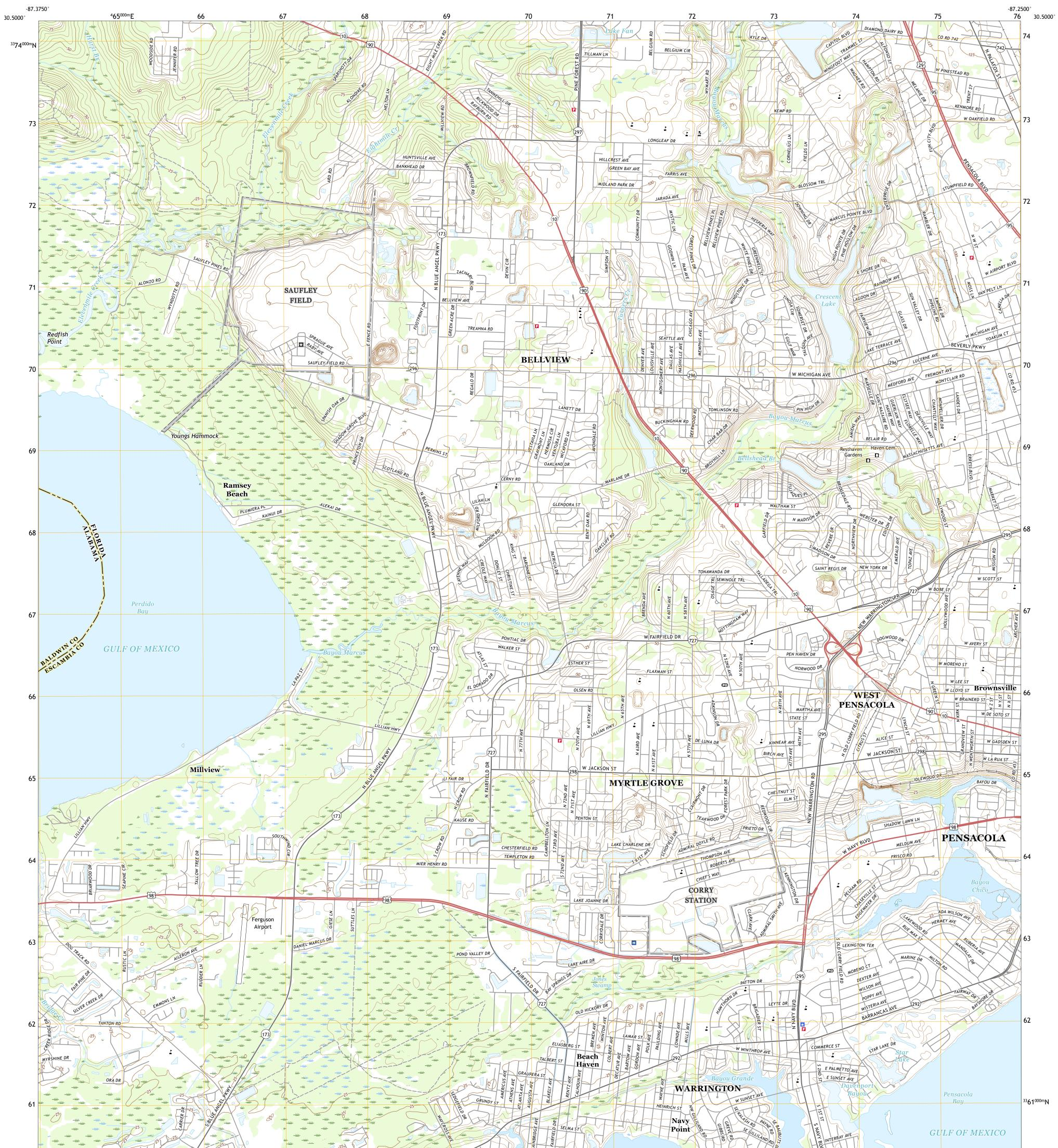
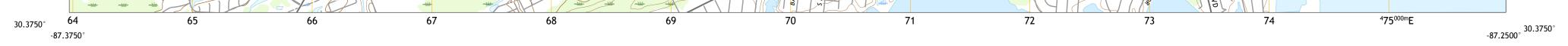


## U.S. DEPARTMENT OF THE INTERIOR U.S. GEOLOGICAL SURVEY



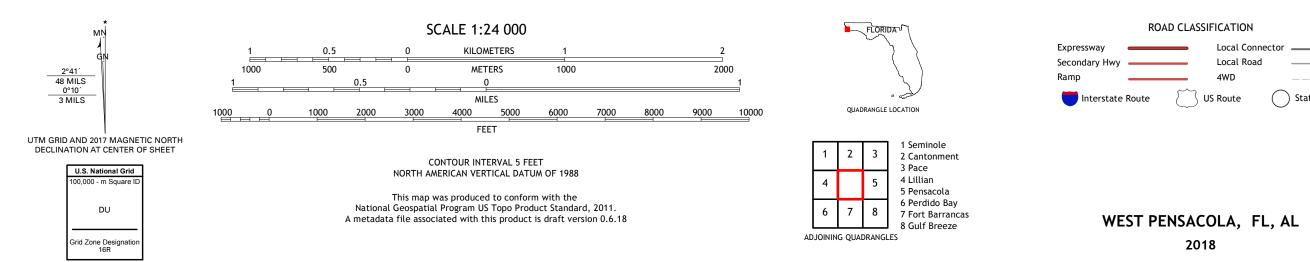
WEST PENSACOLA QUADRANGLE FLORIDA - ALABAMA 7.5-MINUTE SERIES





Produced by the United States Geological Survey North American Datum of 1983 (NAD83) World Geodetic System of 1984 (WGS84). Projection and 1 000-meter grid: Universal Transverse Mercator, Zone 16R This map is not a legal document. Boundaries may be generalized for this map scale. Private lands within government reservations may not be shown. Obtain permission before entering private lands.

Imagery..... Roads..... ...NAIP, September 2015 - January 2016 Imagery.....NAIP, September 2015 - January 2016 Roads.....U.S. Census Bureau, 2016 Names......GNIS, 1979 - 2018 Hydrography......National Hydrography Dataset, 2001 - 2017 Contours.....National Elevation Dataset, 2009 - 2011 Boundaries......Multiple sources; see metadata file 2014 - 2016 Public Land Survey System......BLM, 2017 Wetlands......BKS National Wetlands Inventory 1988 - 2004



## NSN. 7643016361218 NGA REF NO. USGSX24K48314

State Route