


..FWS National Wetlands Inventory Not Available

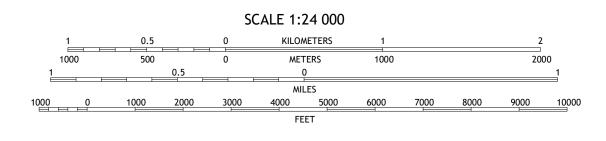
Wetlands....



MJ

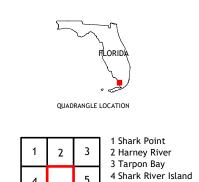
MH

Grid Zone Designation



CONTOURS NOT PRESENT BECAUSE AVAILABLE ELEVATION DATA DO NOT MEET ACCURACY REQUIREMENTS

This map was produced to conform with the National Geospatial Program US Topo Product Standard.



ADJOINING QUADRANGLES

5 Whitewater Bay East

6 Lake Ingraham West 7 Lake Ingraham East 8 Flamingo



