



......National Hydrography Dataset, 2002 -......National Elevation Dataset, ...Multiple sources; see metadata file 2018 -

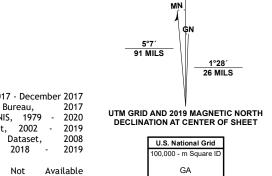
Wetlands Inventory

Produced by the United States Geological Survey

Hydrography.....

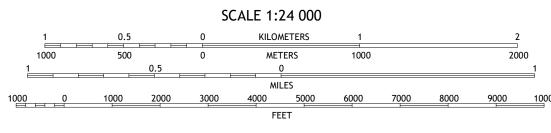
Boundaries...

Wetlands..



GV

Grid Zone Designati 16R

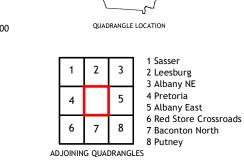


CONTOUR INTERVAL 10 FEET

NORTH AMERICAN VERTICAL DATUM OF 1988

This map was produced to conform with the National Geospatial Program US Topo Product Standard, 2011.

A metadata file associated with this product is draft version 0.6.18



GEORGIA