
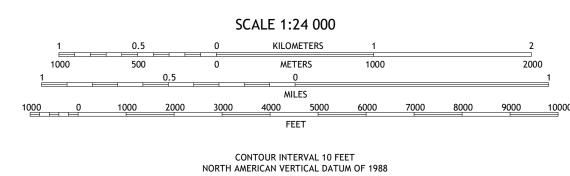


Produced by the United States Geological Survey North American Datum of 1983 (NAD83) World Geodetic System of 1984 (WGS84). Projection and 1 000-meter grid:Universal Transverse Mercator, Zone 16R This map is not a legal document. Boundaries may be generalized for this map scale. Private lands within government reservations may not be shown. Obtain permission before entering private lands. Imagery.... Roads..... Names.....NAIP, September 2017 - December 2017 U.S. Census Bureau, 2017GNIS, 1979 - 2020 Hydrography..... Contours....National Hydrography Dataset, 2002 - 2019National Elevation Dataset, 2018Multiple sources; see metadata file 2018 - 2019 Boundaries... ..FWS National Wetlands Inventory Not Available Wetlands...

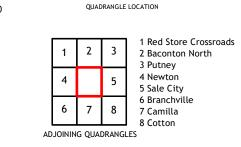


GV

Grid Zone Designation



This map was produced to conform with the National Geospatial Program US Topo Product Standard, 2011. A metadata file associated with this product is draft version 0.6.18



GEORGIA

Secondary Hwy -

Interstate Route

Ramp