
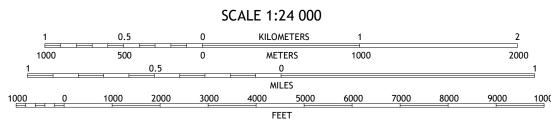


Wetlands Inventory Not Available




GV

Grid Zone Designati 16R



CONTOUR INTERVAL 10 FEET NORTH AMERICAN VERTICAL DATUM OF 1988

This map was produced to conform with the National Geospatial Program US Topo Product Standard, 2011.



ROAD CLASSIFICATION

US Route

Secondary Hwy

Interstate Route

Ramp

Local Connector ——

State Route

Local Road

4WD