
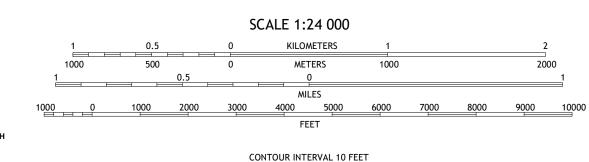


-84.6250°



GV

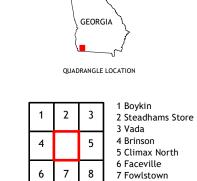
Grid Zone Designati 16R



NORTH AMERICAN VERTICAL DATUM OF 1988

This map was produced to conform with the

National Geospatial Program US Topo Product Standard.



ADJOINING QUADRANGLES

8 Climax South



-84.5000°