




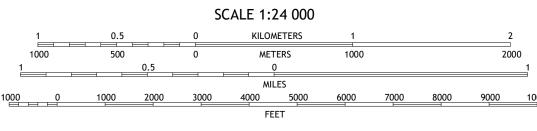
..FWS National Wetlands Inventory 1981 - 2006

Produced by the United States Geological Survey

Boundaries...

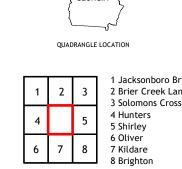


Grid Zone Designation 17S



CONTOUR INTERVAL 10 FEET NORTH AMERICAN VERTICAL DATUM OF 1988

This map was produced to conform with the National Geospatial Program US Topo Product Standard, 2011. A metadata file associated with this product is draft version 0.6.18



ADJOINING QUADRANGLES

ROAD CLASSIFICATION

US Route

Secondary Hwy -

Interstate Route

Local Connector _____

State Route

Local Road

4WD