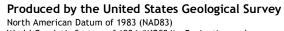


33°30'

82°45'

480 000 FEET 338



339

North American Datum of 1983 (NAD83) World Geodetic System of 1984 (WGS84). Projection and 1 000-meter grid: Universal Transverse Mercator, Zone 17S 10 000-foot ticks: Georgia Coordinate System of 1983 (east zone)


This map is not a legal document. Boundaries may be generalized for this map scale. Private lands within government reservations may not be shown. Obtain permission before entering private lands.

Imagery	NAIP, December 2015
Roads	U.S. Census Bureau, 2015 - 2016
Names	
Hydrography	National Hydrography Dataset, 2015
Contours	National Elevation Dataset, 2008
Boundaries	.Multiple sources; see metadata file 1972 - 2016
	-
WetlandsFWS	6 National Wetlands Inventory 1977 - 2014

<u>6° 12′</u> 110 MILS G 0° 56′ 17 MILS UTM GRID AND 2017 MAGNETIC NORTH DECLINATION AT CENTER OF SHEET U.S. National Grid 100,000-m Square ID LT Grid Zone Designation 17S

340

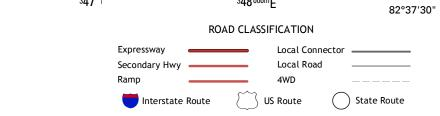
341



This map was produced to conform with the National Geospatial Program US Topo Product Standard, 2011. A metadata file associated with this product is draft version 0.6.19

344

3**43**



347

348000mE

CADLEY, GA

2017



³46

GEORGIA

QUADRANGLE LOCATION

NSN. 7643016361390