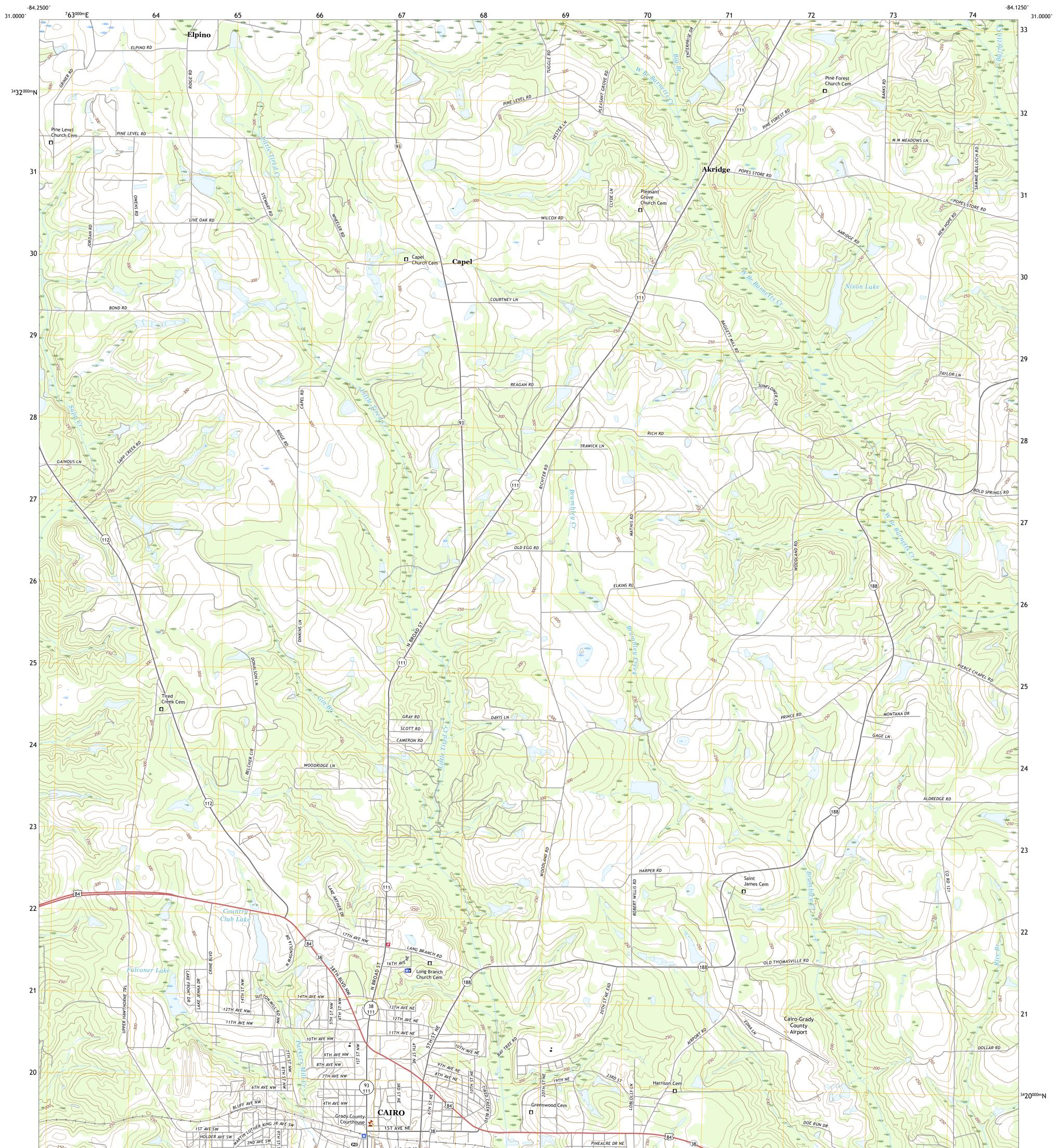
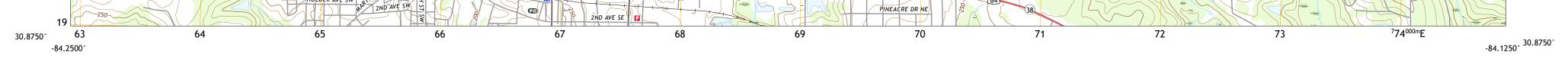


## U.S. DEPARTMENT OF THE INTERIOR U.S. GEOLOGICAL SURVEY



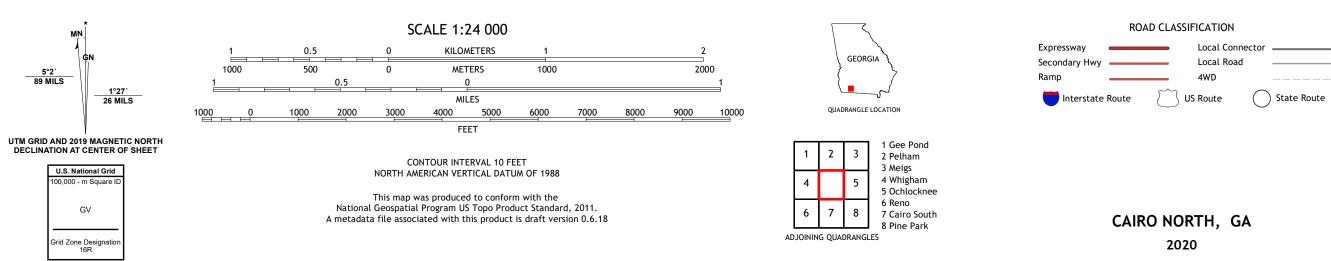
CAIRO NORTH QUADRANGLE GEORGIA - GRADY COUNTY 7.5-MINUTE SERIES





Produced by the United States Geological Survey North American Datum of 1983 (NAD83) World Geodetic System of 1984 (WGS84). Projection and 1 000-meter grid:Universal Transverse Mercator, Zone 16R This map is not a legal document. Boundaries may be generalized for this map scale. Private lands within government reservations may not be shown. Obtain permission before entering private lands.

Imagery......NAIP, September 2017 - December 2017Roads......U.S.CensusBureau,2017Names......GNIS, 1979 - 2020Hydrography......NationalHydrography Dataset,2002 - 2019Contours.....NationalElevationDataset,2018Boundaries.....Multiplesources;seemetadatafile2018 - 2019Wetlands......FWSNationalWetlandsInventoryNotAvailable



## NSN. 7 6 4 3 0 1 6 3 6 1 3 9 2 NGA REF NO. US GS X 2 4 K 6 6 7 5