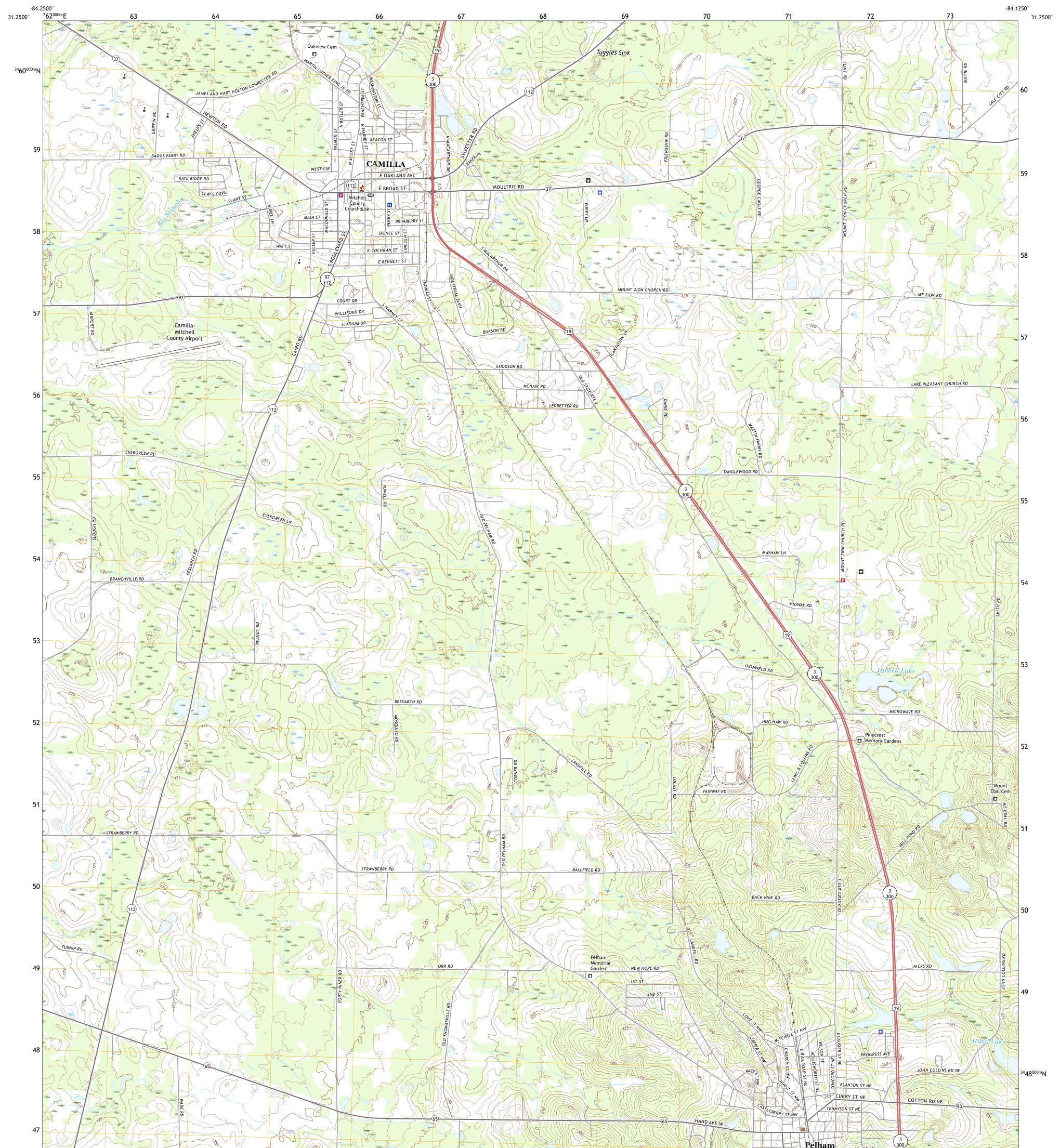
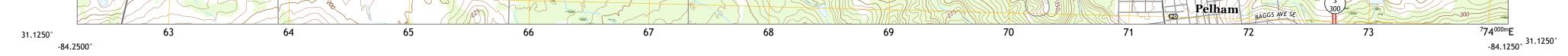


U.S. DEPARTMENT OF THE INTERIOR U.S. GEOLOGICAL SURVEY



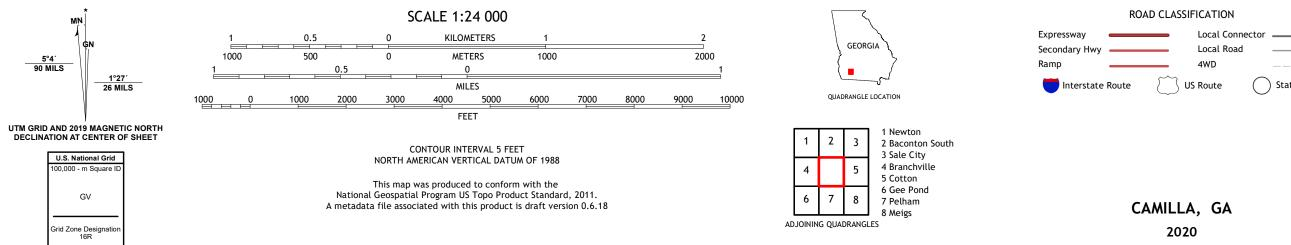






Produced by the United States Geological Survey North American Datum of 1983 (NAD83) World Geodetic System of 1984 (WGS84). Projection and 1 000-meter grid:Universal Transverse Mercator, Zone 16R This map is not a legal document. Boundaries may be generalized for this map scale. Private lands within government reservations may not be shown. Obtain permission before entering private lands.

......NAIP, September 2017 - December 2017 U.S. Census Bureau, 2017GNIS, 1979 - 2020 Imagery... Roads..... Names.....National Hydrography Dataset, 1899 -.....National Elevation Dataset,Multiple sources; see metadata file 2018 -2019 2018 2019 Hydrography..... Contours.. Boundaries... ..FWS National Wetlands Inventory Not Available Wetlands...



NSN. 7643016361398 NGA REF NO. US GS X 24 K 6898

State Route