

## Produced by the United States Geological Survey North American Datum of 1983 (NAD83) World Geodetic System of 1984 (WGS84). Projection and 1 000-meter grid: Universal Transverse Mercator, Zone 17R 10 000-foot ticks: Georgia Coordinate System of 1983 (west Zone) zone)

5° 6′ 91 MILS GN

UTM GRID AND 2017 MAGNETIC NORTH DECLINATION AT CENTER OF SHEET

U.S. National Grid 100,000-m Square ID

KR

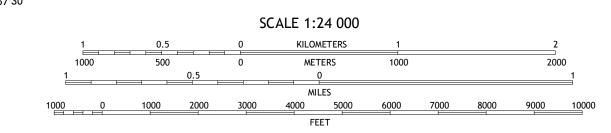
Grid Zone Designatio 17R

1° 33′ 28 MILS

This map is not a legal document. Boundaries may be generalized for this map scale. Private lands within government reservations may not be shown. Obtain permission before entering private lands.

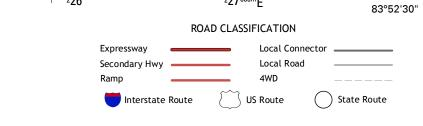
Imagery	NAIP, December 2	2015
Roads	U.S. Census Bureau, 2015 - 2	2016
Names	GNIS, 2	2016
Hydrography	National Hydrography Dataset, 2	2015
Contours	National Elevation Dataset, 2	2008
Boundaries	Multiple sources; see metadata file 1972 - 2	2016

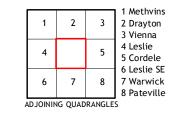
Wetlands......FWS National Wetlands Inventory 1977 - 2014





This map was produced to conform with the National Geospatial Program US Topo Product Standard, 2011. A metadata file associated with this product is draft version 0.6.19





GEORGIA

QUADRANGLE LOCATION

COBB, GA 2017