

83°52'30"

Produced by the United States Geological Survey North American Datum of 1983 (NAD83) World Geodetic System of 1984 (WGS84). Projection and 1 000-meter grid: Universal Transverse Mercator, Zone 17R 10 000-foot ticks: Georgia Coordinate System of 1983 (west zone)

5° 4′ 90 MILS GN

UTM GRID AND 2017 MAGNETIC NORTH DECLINATION AT CENTER OF SHEET

U.S. National Grid

100,000-m Square ID

KQ


Grid Zone Designation 17R

1° 27′ 26 MILS

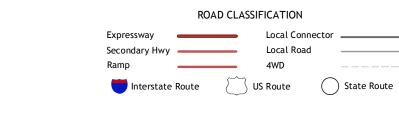
This map is not a legal document. Boundaries may be generalized for this map scale. Private lands within government reservations may not be shown. Obtain permission before entering private lands.

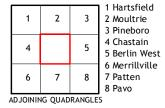
Imagery	NAIP, December 2	2015
Roads	U.S. Census Bureau, 2015 - 2	2016
Names	GNIS, 2	2016
Hydrography	National Hydrography Dataset, 2	2015
Contours	National Elevation Dataset, 2	2008
Boundaries	Multiple sources; see metadata file 1972 - 2	2016

Wetlands......FWS National Wetlands Inventory 1977 - 2014



This map was produced to conform with the National Geospatial Program US Topo Product Standard, 2011. A metadata file associated with this product is draft version 0.6.19





GEORGIA

QUADRANGLE LOCATION

COOLIDGE, GA 2017

NSN. 7643016361458