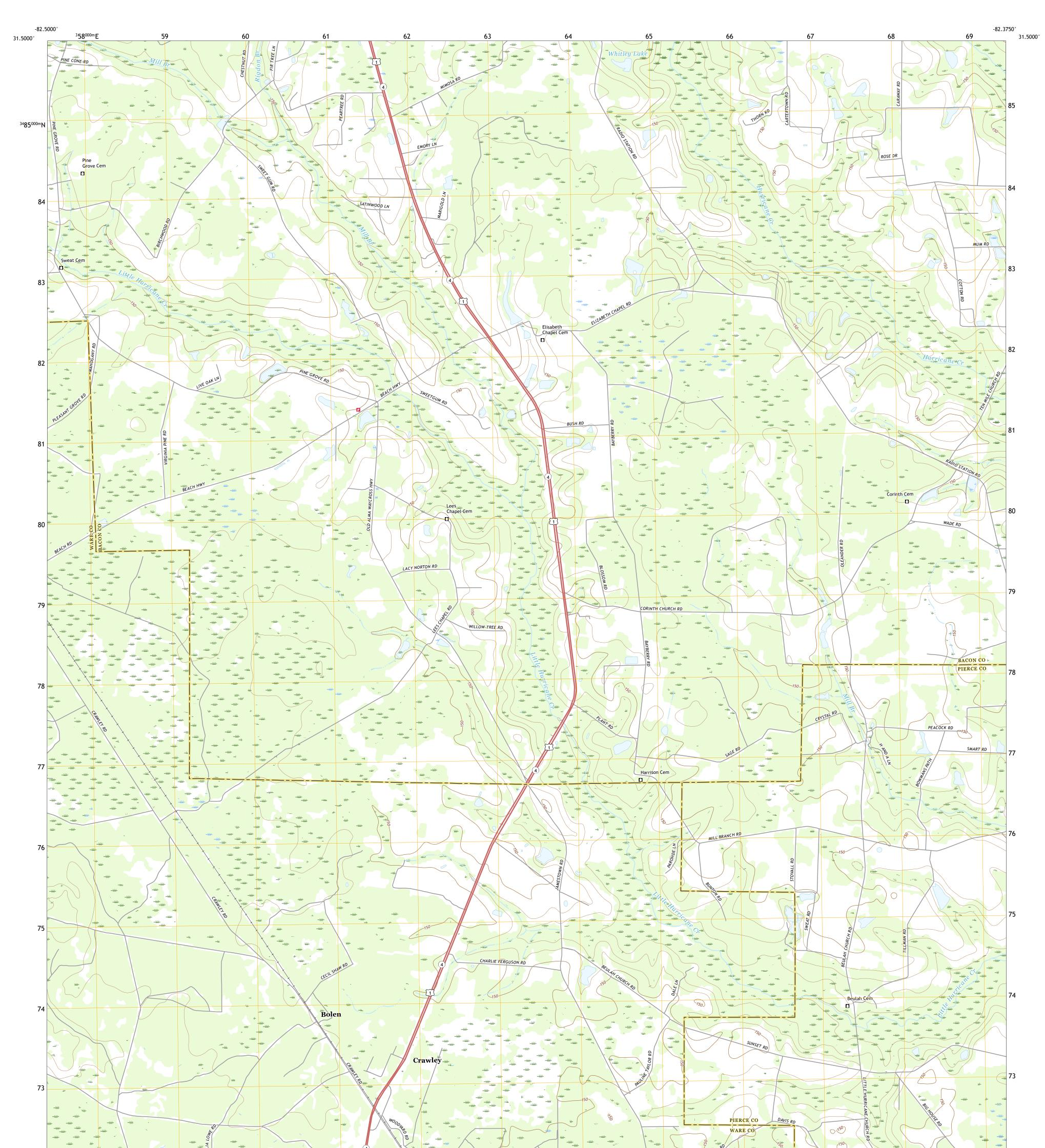
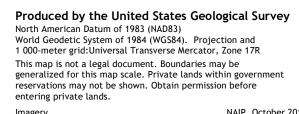
The National Map
US Topo


U.S. DEPARTMENT OF THE INTERIOR
U.S. GEOLOGICAL SURVEY





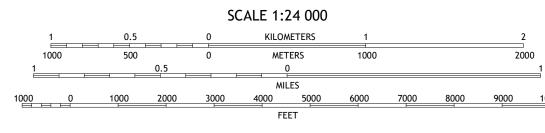
31.3750°

-82.5000°



LQ

Grid Zone Designation



CONTOUR INTERVAL 10 FEET
NORTH AMERICAN VERTICAL DATUM OF 1988

This map was produced to conform with the
National Geospatial Program US Topo Product Standard, 2011.
A metadata file associated with this product is draft version 0.6.18



ADJOINING QUADRANGLES

4 Beach 5 Mershon

6 Talmo 7 Dixie Union

8 Blackshear West





<sup>3</sup>69<sup>000m</sup>E

-82.3750°