

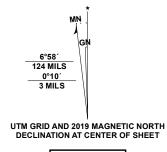


..FWS National Wetlands Inventory Not Available

Produced by the United States Geological Survey

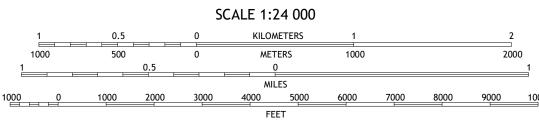
Boundaries...

Wetlands...



MQ

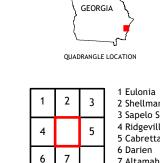
Grid Zone Designati 17R



CONTOUR INTERVAL 5 FEET NORTH AMERICAN VERTICAL DATUM OF 1988

This map was produced to conform with the National Geospatial Program US Topo Product Standard, 2011.

A metadata file associated with this product is draft version 0.6.18



ROAD CLASSIFICATION

US Route

Secondary Hwy

Interstate Route

Ramp

Local Connector ——

State Route

Local Road

4WD