


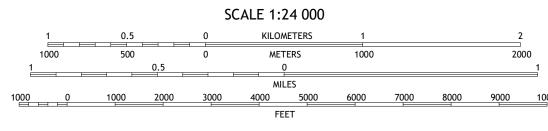


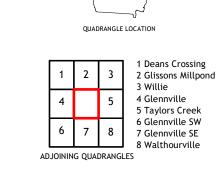
..FWS National Wetlands Inventory Not Available

Produced by the United States Geological Survey
North American Datum of 1983 (NAD83)
World Geodetic System of 1984 (WGS84). Projection and
1 000-meter grid:Universal Transverse Mercator, Zone 17R



Grid Zone Designat 17S 17R 32°N





ROAD CLASSIFICATION

US Route

4WD

Secondary Hwy -

Interstate Route