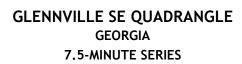
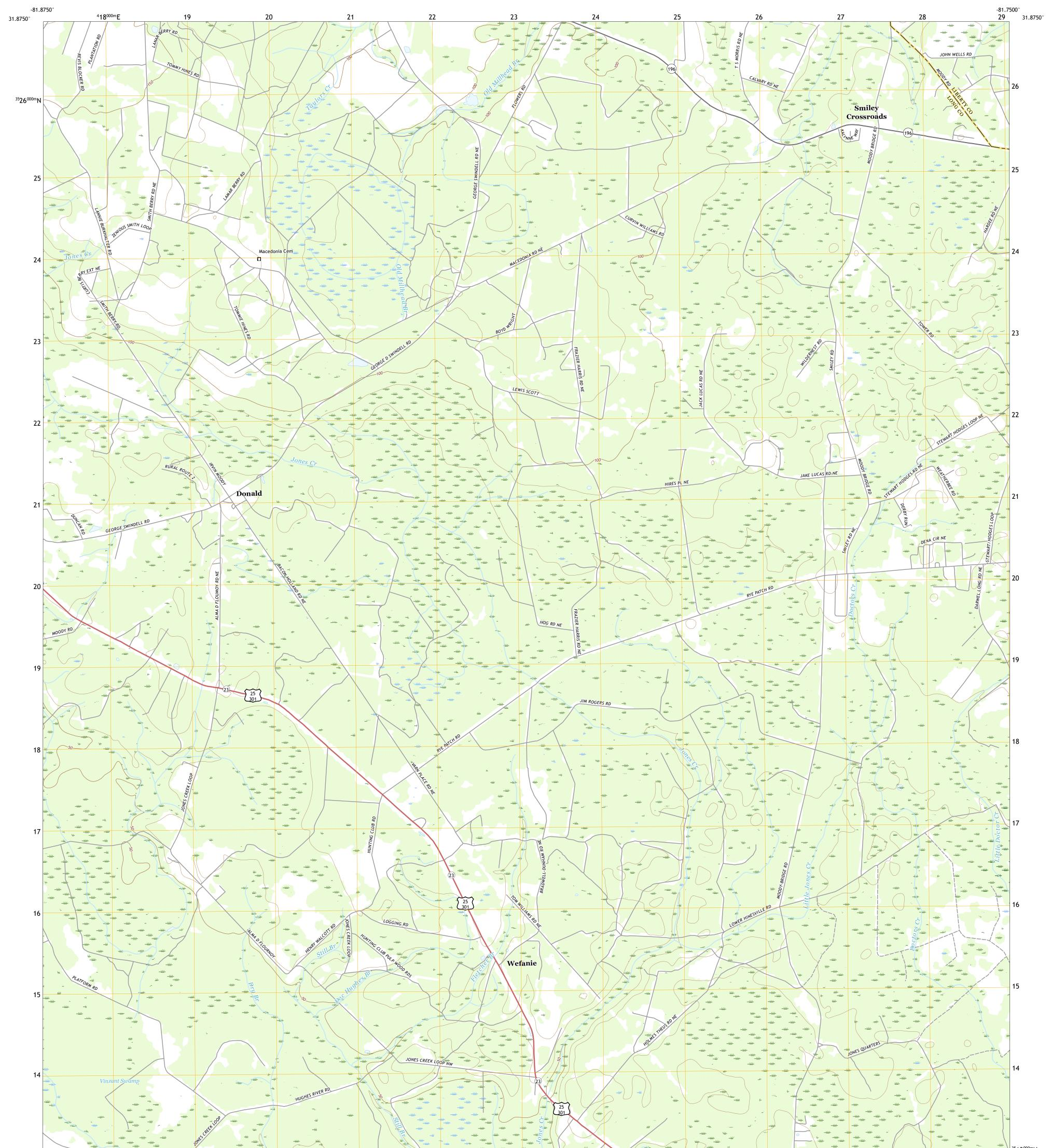


## U.S. DEPARTMENT OF THE INTERIOR U.S. GEOLOGICAL SURVEY



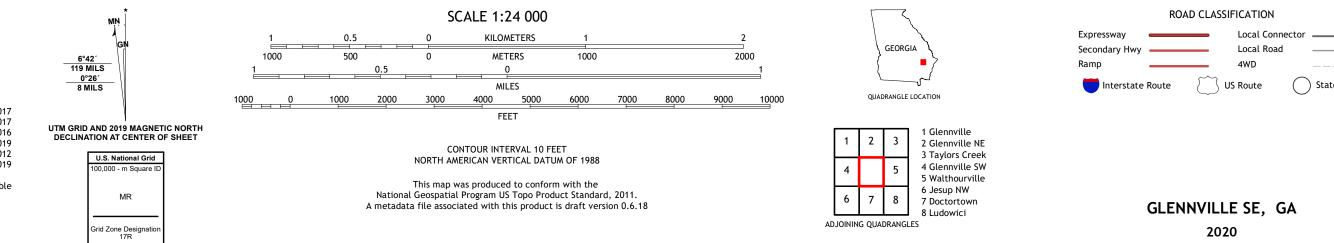






**Produced by the United States Geological Survey** North American Datum of 1983 (NAD83) World Geodetic System of 1984 (WGS84). Projection and 1 000-meter grid:Universal Transverse Mercator, Zone 17R This map is not a legal document. Boundaries may be generalized for this map scale. Private lands within government reservations may not be shown. Obtain permission before entering private lands.

......NAIP, October 2017 - December 2017 U.S. Census Bureau, 2017 ......GNIS, 1979 - 2016 .......National Hydrography Dataset, 2002 - 2019 .....National Elevation Dataset, 2008 - 2012 .....Multiple sources; see metadata file 2018 - 2019 Imagery.... Roads..... Names..... Hydrography..... Contours..... Boundaries...... ..FWS National Wetlands Inventory Not Available Wetlands...



## NSN. 7643016361605 NGA REF NO. USGSX24K17471

\_\_\_\_

State Route