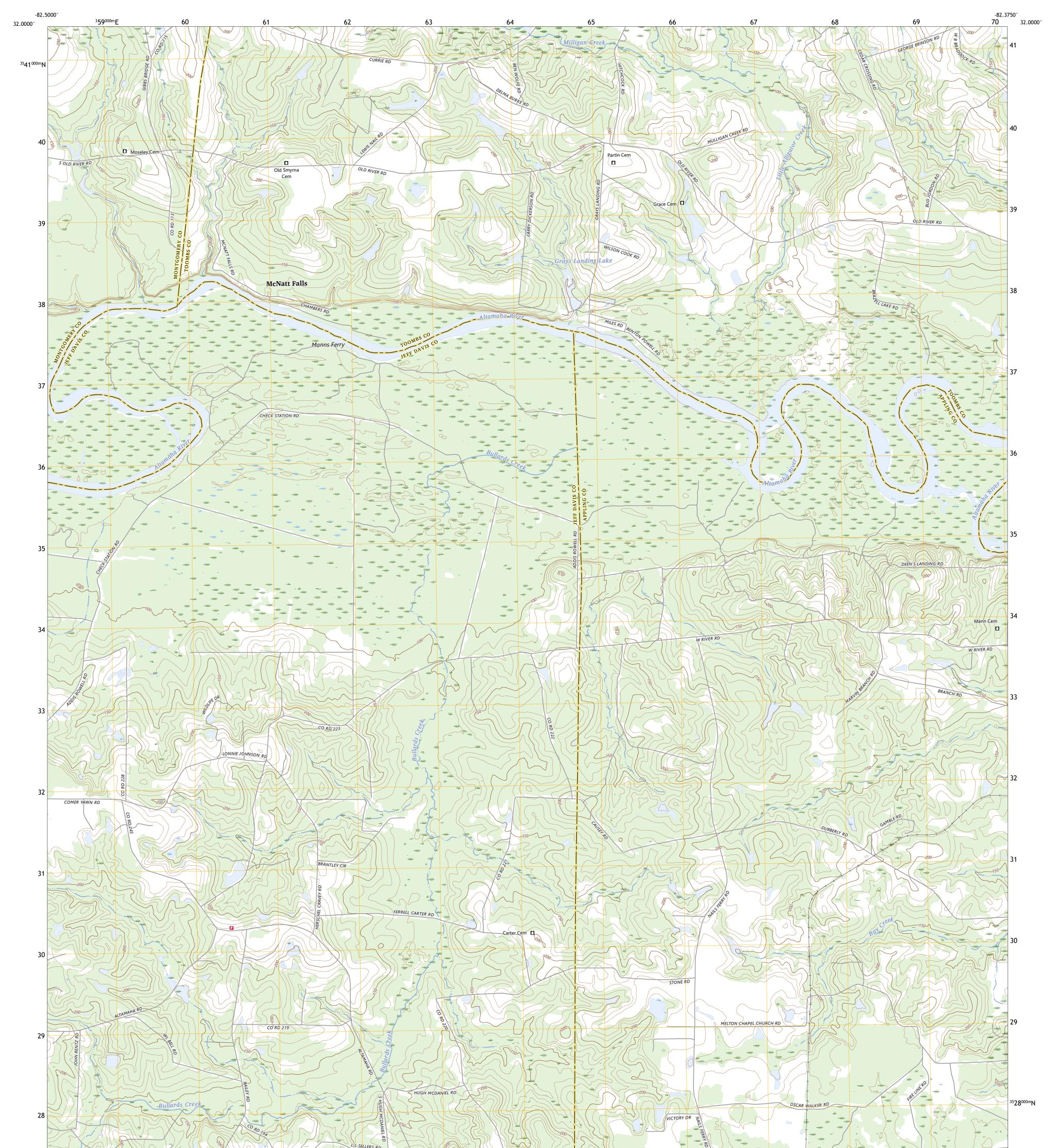
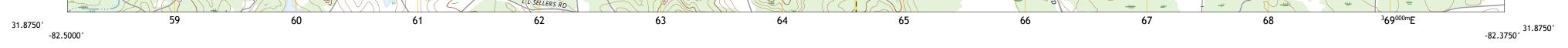


U.S. DEPARTMENT OF THE INTERIOR U.S. GEOLOGICAL SURVEY



GRAYS LANDING QUADRANGLE GEORGIA 7.5-MINUTE SERIES





Produced by the United States Geological Survey North American Datum of 1983 (NAD83) World Geodetic System of 1984 (WGS84). Projection and 1 000-meter grid:Universal Transverse Mercator, Zone 17R This map is not a legal document. Boundaries may be generalized for this map scale. Private lands within government reservations may not be shown. Obtain permission before entering private lands.

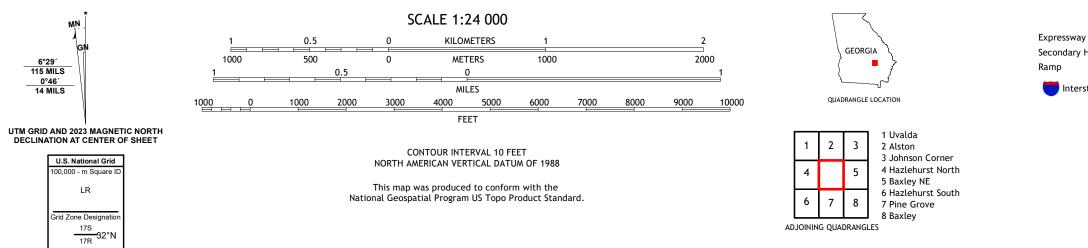
Imagery..... Roads...... Names..... Wetlands.... ..FWS National Wetlands Inventory Not Available

MN .

LR

6°29′ 115 MILS

0°46′ 14 MILS



ROAD CLASSIFICATION Local Connector Expressway Local Road Secondary Hwy 🗕 _____ ____ 4WD _____ US Route State Route Interstate Route

GRAYS LANDING, GA

2024

