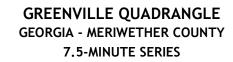
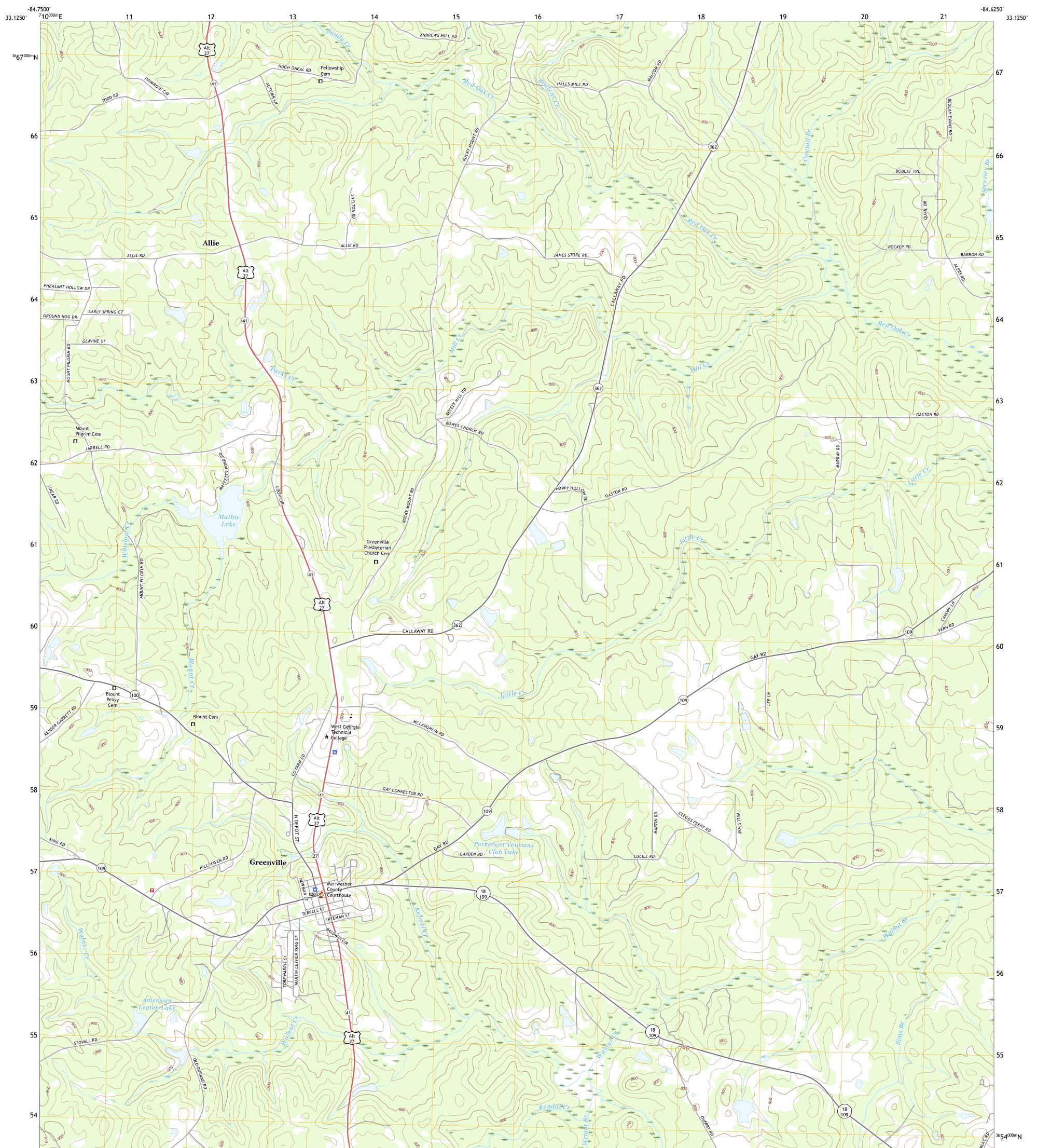


U.S. DEPARTMENT OF THE INTERIOR U.S. GEOLOGICAL SURVEY










Produced by the United States Geological Survey North American Datum of 1983 (NAD83) World Geodetic System of 1984 (WGS84). Projection and 1 000-meter grid:Universal Transverse Mercator, Zone 16S This map is not a legal document. Boundaries may be generalized for this map scale. Private lands within government reservations may not be shown. Obtain permission before entering private lands.

.....NAIP, September 2017 - December 2017 U.S. Census Bureau, 2017GNIS, 1979 - 2020National Hydrography Dataset, 1899 - 2019National Elevation Dataset, 2008Multiple sources; see metadata file 2018 - 2019 Imagery.... Roads..... Names..... Hydrography...... Contours..... Boundaries... ..FWS National Wetlands Inventory Not Available Wetlands...



NGA REF NO. USGSX24K18443

State Route