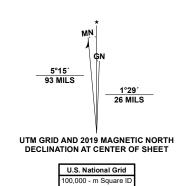



Produced by the United States Geological Survey



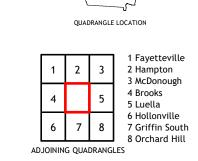
GB

Grid Zone Designati 16S



This map was produced to conform with the National Geospatial Program US Topo Product Standard, 2011.

A metadata file associated with this product is draft version 0.6.18



GEORGIA