
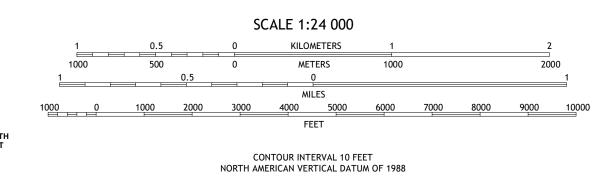


U.S. DEPARTMENT OF THE INTERIOR
U.S. GEOLOGICAL SURVEY

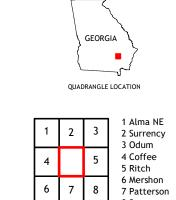


LQ

Grid Zone Designati 17R



This map was produced to conform with the National Geospatial Program US Topo Product Standard, 2011. A metadata file associated with this product is draft version 0.6.18



ADJOINING QUADRANGLES

8 Screven

