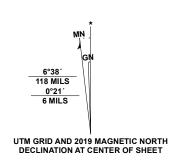




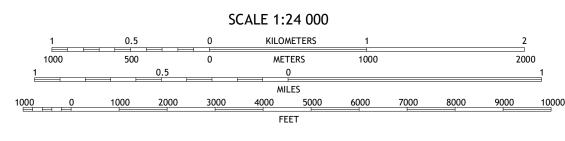
Produced by the United States Geological Survey



U.S. National Grid 100,000 - m Square ID

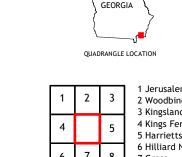
MQ

Grid Zone Designation



CONTOUR INTERVAL 5 FEET
NORTH AMERICAN VERTICAL DATUM OF 1988

This map was produced to conform with the National Geospatial Program US Topo Product Standard, 2011. A metadata file associated with this product is draft version 0.6.18



ROAD CLASSIFICATION

US Route

Secondary Hwy

Interstate Route

Local Road

State Route

4WD