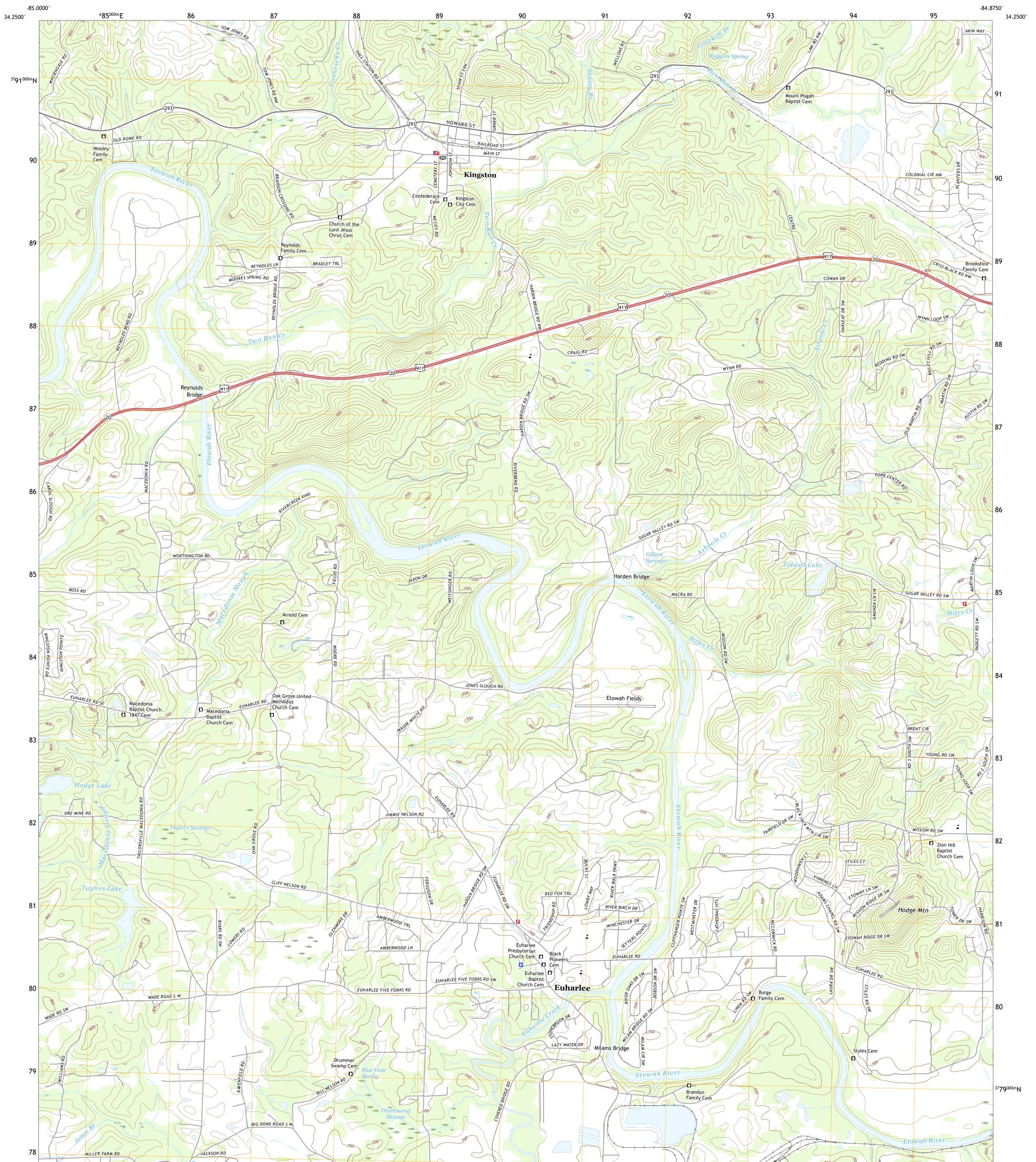



U.S. DEPARTMENT OF THE INTERIOR U.S. GEOLOGICAL SURVEY



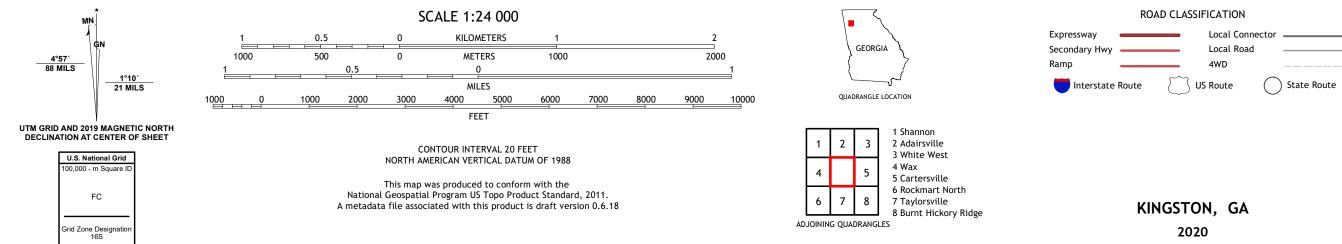
KINGSTON QUADRANGLE GEORGIA - BARTOW COUNTY 7.5-MINUTE SERIES





Produced by the United States Geological Survey North American Datum of 1983 (NAD83) World Geodetic System of 1984 (WGS84). Projection and 1 000-meter grid:Universal Transverse Mercator, Zone 16S This map is not a legal document. Boundaries may be generalized for this map scale. Private lands within government reservations may not be shown. Obtain permission before entering private lands.

Imagery......NAIP, September 2017 - December 2017Roads......U.S.CensusBureau,2017Names......GNIS, 1979 - 2020Hydrography......NationalHydrography Dataset, 2001 - 2018Contours.....NationalElevationDoundaries.....Nultiplesources; seeMetlands.....FWSNationalWetlandsInventoryNotAvailable



NSN. 7 6 4 3 0 1 6 3 6 1 7 2 1 NGA REF NO. US GS X 2 4 K 2 3 6 5 2