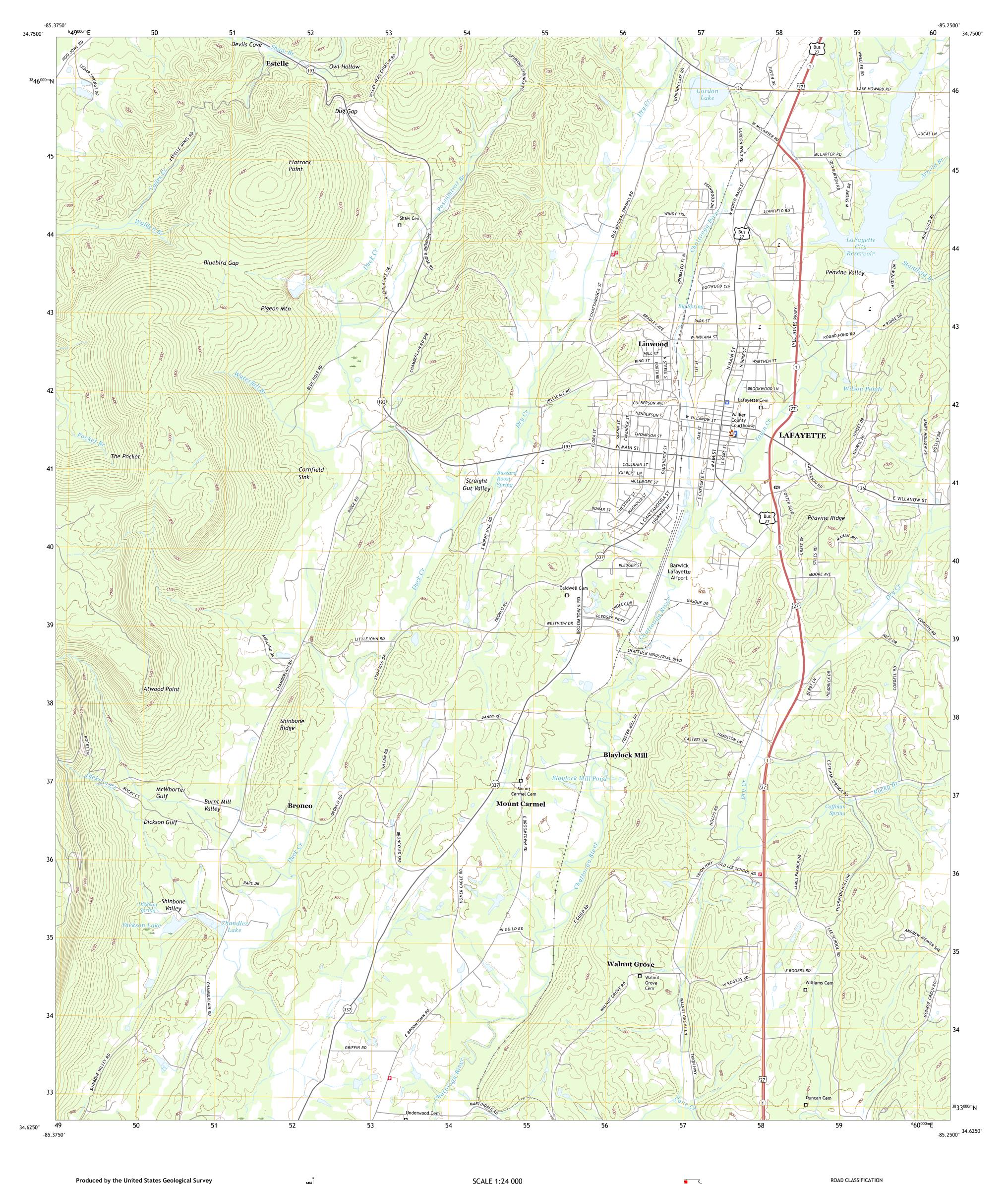
7.5-MINUTE SERIES






North American Datum of 1983 (NAD83) World Geodetic System of 1984 (WGS84). Projection and 1 000-meter grid:Universal Transverse Mercator, Zone 16S This map is not a legal document. Boundaries may be generalized for this map scale. Private lands within government reservations may not be shown. Obtain permission before entering private lands. Imagery.... Roads..... Names..... Hydrography.....

..FWS National Wetlands Inventory Not Available

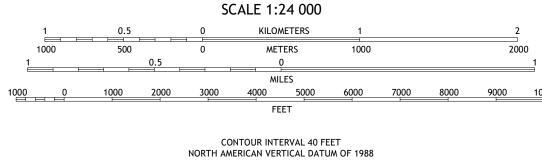
Boundaries...

Wetlands...



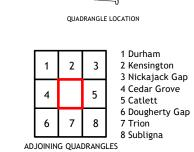
FD

Grid Zone Designation 16S



This map was produced to conform with the National Geospatial Program US Topo Product Standard, 2011.

A metadata file associated with this product is draft version 0.6.18



Secondary Hwy

Interstate Route

Ramp

Local Connector _____

State Route

Local Road

4WD

US Route