


North American Datum of 1983 (NAD83) World Geodetic System of 1984 (WGS84). Projection and 1 000-meter grid:Universal Transverse Mercator, Zone 17R This map is not a legal document. Boundaries may be generalized for this map scale. Private lands within government reservations may not be shown. Obtain permission before entering private lands. Imagery.... Roads..... Names..... Hydrography...... Contours....

Produced by the United States Geological Survey

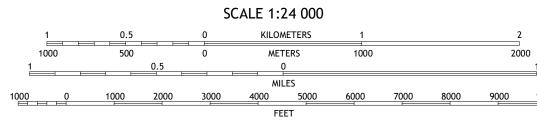
Boundaries...

Wetlands...

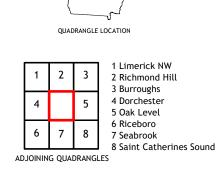
..FWS National Wetlands Inventory Not Available



Grid Zone Designation



CONTOUR INTERVAL 5 FEET
NORTH AMERICAN VERTICAL DATUM OF 1988 This map was produced to conform with the National Geospatial Program US Topo Product Standard, 2011. A metadata file associated with this product is draft version 0.6.18





Secondary Hwy

Interstate Route

ROAD CLASSIFICATION

US Route

Local Connector _____

State Route

Local Road

4WD