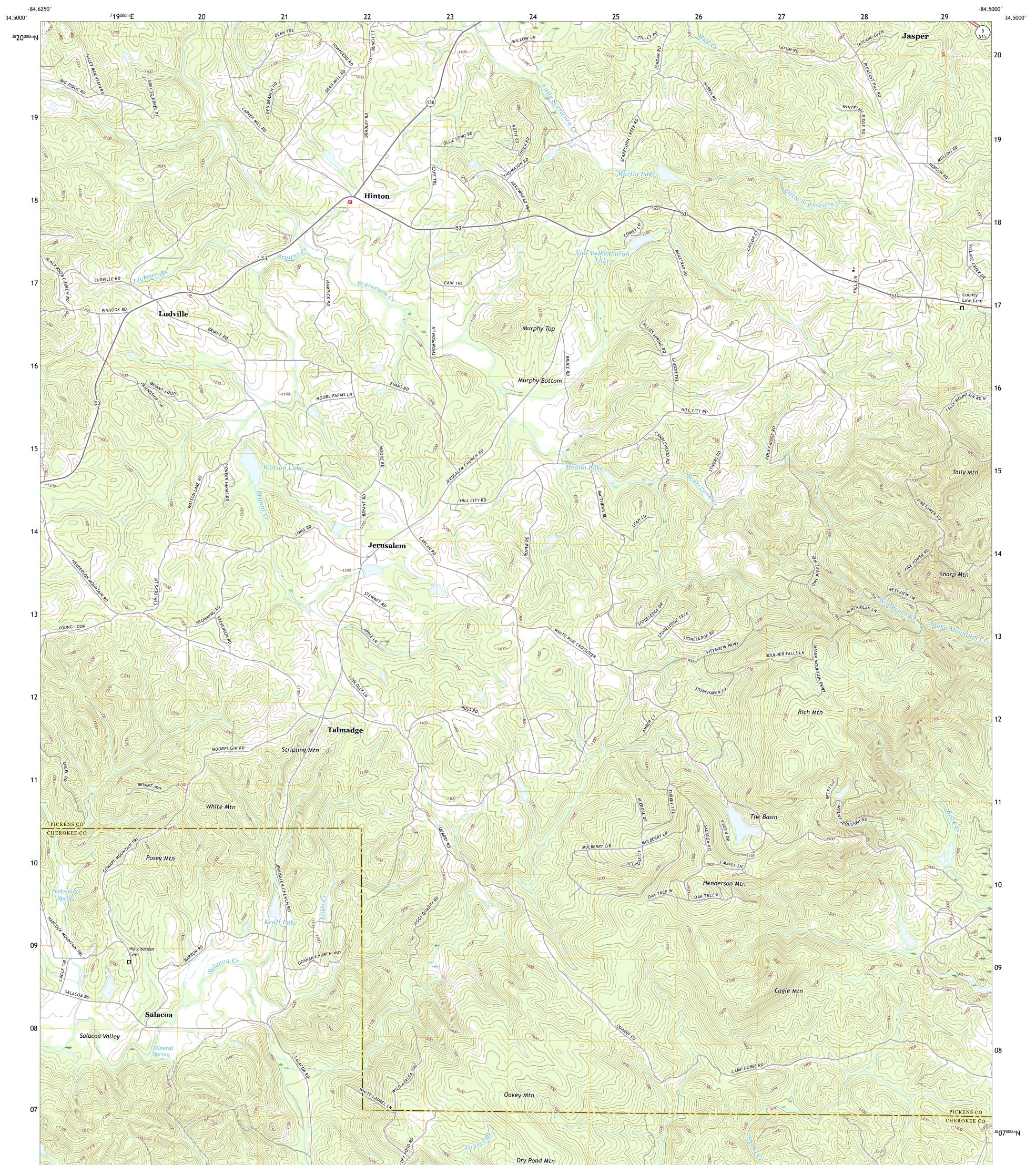
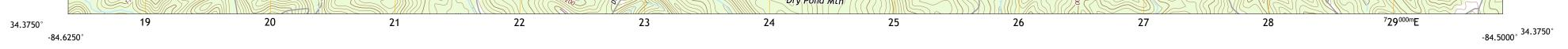


U.S. DEPARTMENT OF THE INTERIOR U.S. GEOLOGICAL SURVEY



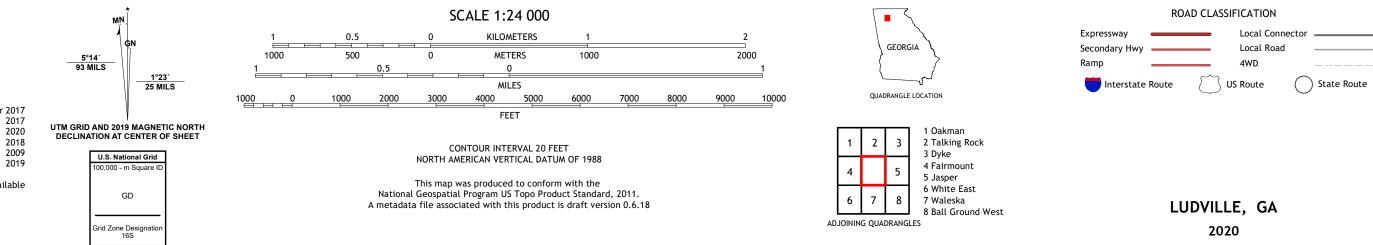
LUDVILLE QUADRANGLE GEORGIA 7.5-MINUTE SERIES





Produced by the United States Geological Survey North American Datum of 1983 (NAD83) World Geodetic System of 1984 (WGS84). Projection and 1 000-meter grid:Universal Transverse Mercator, Zone 16S This map is not a legal document. Boundaries may be generalized for this map scale. Private lands within government reservations may not be shown. Obtain permission before entering private lands.

Imagery......NAIP, September 2017 - December 2017Roads.....NAIP, September 2017 - December 2017Roads.....NAIP, September 2017 - December 2017Names.....GNIS, 1979 - 2020Hydrography.....National Hydrography Dataset, 2001 - 2018Contours.....National Elevation Dataset, 2009Boundaries.....Multiple sources; see metadata file 2018 - 2019Wetlands.....FWS National Wetlands Inventory Not Available



NSN. 7 6 4 3 0 1 6 3 6 1 7 7 1 NGA REF NO. US GS X 2 4 K 7 0 7 6 4