

32°00'

85°00'

Produced by the United States Geological Survey North American Datum of 1983 (NAD83) World Geodetic System of 1984 (WGS84). Projection and 1 000-meter grid: Universal Transverse Mercator, Zone 16S 10 000-foot ticks: Georgia Coordinate System of 1983 (west Zone) zone)

2 040 000 FEET 6**90**

692

UTM GRID AND 2017 MAGNETIC NORTH DECLINATION AT CENTER OF SHEET

U.S. National Grid 100,000-m Square ID

FA GA

Grid Zone Designation 16S


1° 6′ 19 MILS

4° 27′ 79 MILS

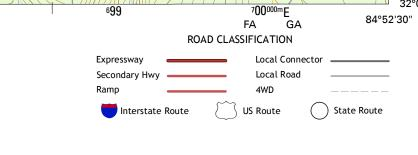
691

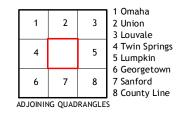
This map is not a legal document. Boundaries may be generalized for this map scale. Private lands within government reservations may not be shown. Obtain permission before entering private lands. entering private lands. Imagery......NAIP, December 2015 Roads........ONIS, 2016 Names.......ONIS, 2016 Hydrography......National Hydrography Dataset, 2015 Contours.....National Elevation Dataset, 2008 Boundaries......Multiple sources; see metadata file 1972 - 2016

Wetlands......FWS National Wetlands Inventory 1977 - 2014



This map was produced to conform with the National Geospatial Program US Topo Product Standard, 2011. A metadata file associated with this product is draft version 0.6.19





698

GEORGIA

QUADRANGLE LOCATION

697

LUMPKIN SW, GA 2017