



North American Datum of 1983 (NAD83) World Geodetic System of 1984 (WGS84). Projection and 1 000-meter grid:Universal Transverse Mercator, Zone 16S This map is not a legal document. Boundaries may be generalized for this map scale. Private lands within government reservations may not be shown. Obtain permission before entering private lands. Imagery.... Roads..... ...NAIP, September 2017 - December 2017 U.S. Census Bureau, 2016 - 2017 ......GNIS, 1979 - 2023 Names..... Hydrography.....


Wetlands Inventory Not Available

Produced by the United States Geological Survey

..FWS National

Boundaries....

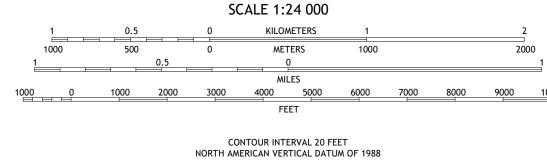
Wetlands...



GC

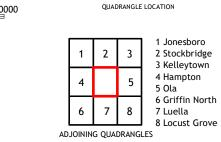
GB

Grid Zone Designati 16S



This map was produced to conform with the

National Geospatial Program US Topo Product Standard.



GEORGIA

ROAD CLASSIFICATION

US Route

Secondary Hwy -

Interstate Route

Local Connector —

State Route

Local Road

4WD