




North American Datum of 1983 (NAD83) World Geodetic System of 1984 (WGS84). Projection and 1 000-meter grid:Universal Transverse Mercator, Zone 17R This map is not a legal document. Boundaries may be generalized for this map scale. Private lands within government reservations may not be shown. Obtain permission before entering private lands. Imagery.... Roads..... Names..... Hydrography..... Contours....

..FWS National Wetlands Inventory Not Available

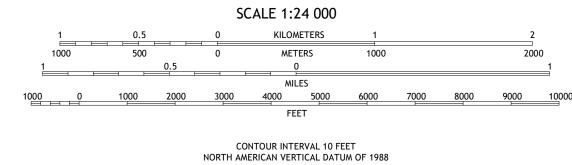
Produced by the United States Geological Survey

Boundaries...

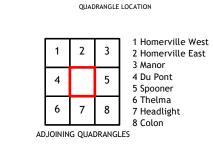


LQ

Grid Zone Designation



This map was produced to conform with the National Geospatial Program US Topo Product Standard, 2011. A metadata file associated with this product is draft version 0.6.18



Secondary Hwy -

Interstate Route

Ramp

ROAD CLASSIFICATION

US Route

Local Road

State Route

4WD