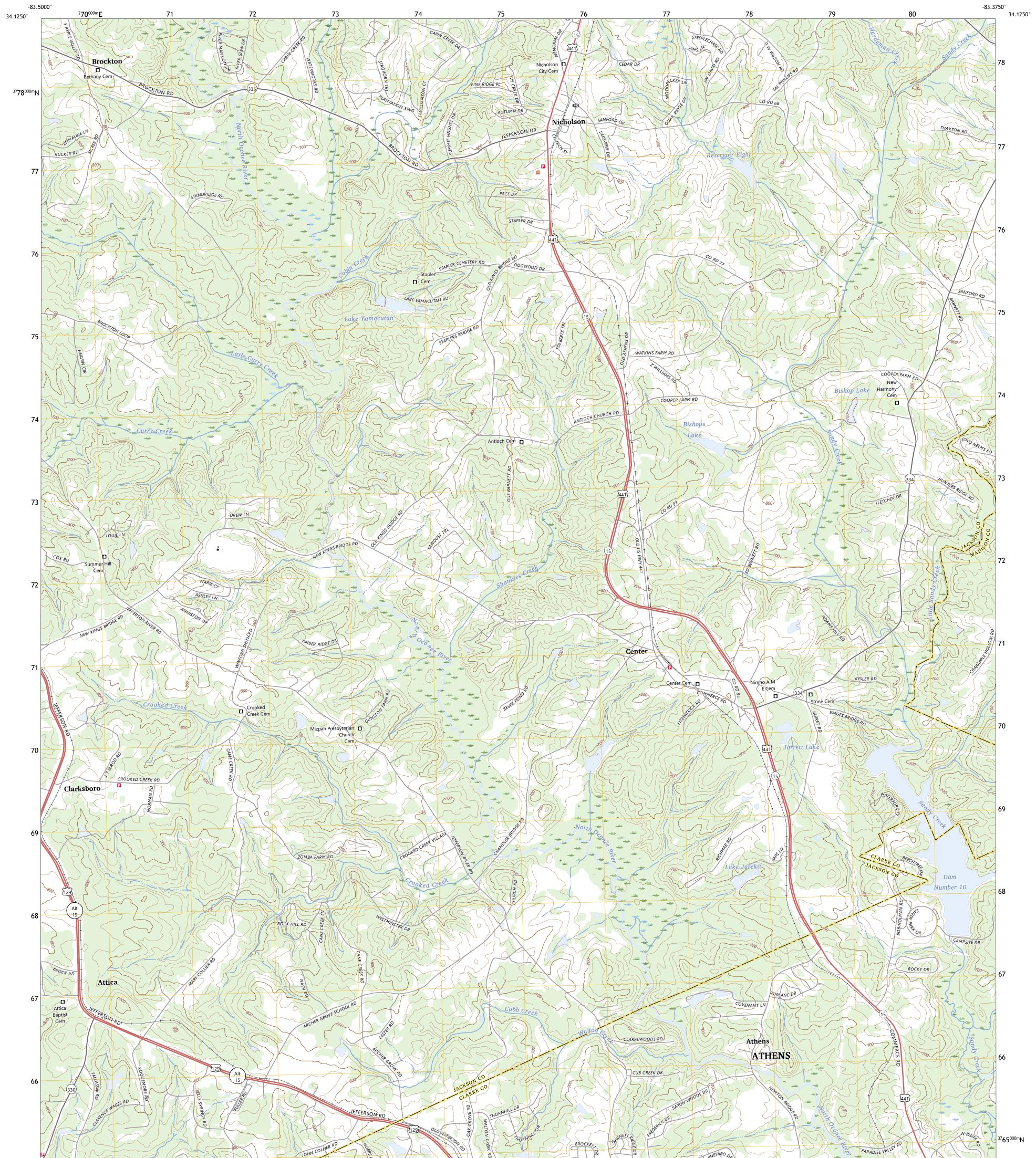
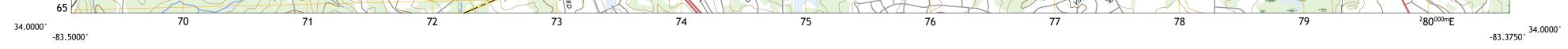
Science for a changing world

U.S. DEPARTMENT OF THE INTERIOR U.S. GEOLOGICAL SURVEY



NICHOLSON QUADRANGLE GEORGIA 7.5-MINUTE SERIES





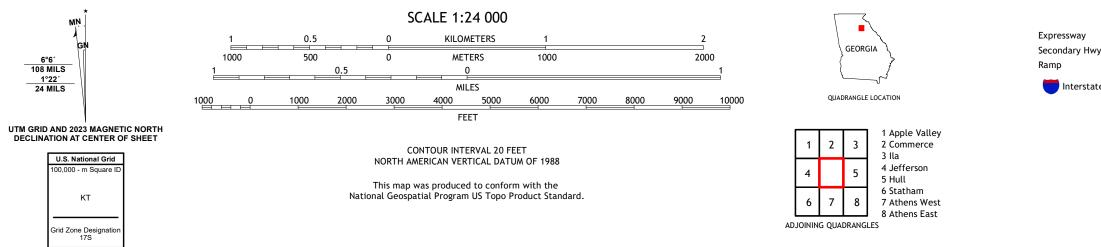
Produced by the United States Geological Survey North American Datum of 1983 (NAD83) World Geodetic System of 1984 (WGS84). Projection and 1 000-meter grid:Universal Transverse Mercator, Zone 175 This map is not a legal document. Boundaries may be generalized for this map scale. Private lands within government reservations may not be shown. Obtain permission before entering private lands.

Imagery.... Roads..... Names.....NAIP, September 2017 - December 2017U.S. Census Bureau, 2016 - 2017GNIS, 1979 - 2023National Hydrography Dataset, 2002 - 2022National Elevation Dataset, 2023Multiple sources; see metadata file 2021 - 2022 Hydrography..... Contours.. Boundaries.... ..FWS National Wetlands Inventory Not Available Wetlands....

MN

6°6′ 108 MILS

1°22′ 24 MILS



ROAD CLASSIFICATION Local Connector Local Road Secondary Hwy 🗕 _____ ____ 4WD _____ US Route State Route lnterstate Route

NICHOLSON, GA

2024

