




Produced by the United States Geological Survey

This map is not a legal document. Boundaries may be generalized for this map scale. Private lands within government reservations may not be shown. Obtain permission before

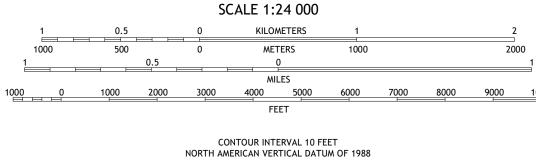
North American Datum of 1983 (NAD83) World Geodetic System of 1984 (WGS84). Projection and 1 000-meter grid:Universal Transverse Mercator, Zone 17R



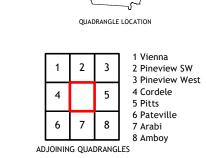
U.S. National Grid 100,000 - m Square ID

Grid Zone Designat

17R 17R 32°N



This map was produced to conform with the National Geospatial Program US Topo Product Standard, 2011. A metadata file associated with this product is draft version 0.6.18



GEORGIA

ROAD CLASSIFICATION

US Route

Secondary Hwy -

Interstate Route

Local Connector _____

State Route

Local Road

4WD