


84°52'30"



MN

UTM GRID AND 2011 MAGNETIC NORTH DECLINATION AT CENTER OF SHEET

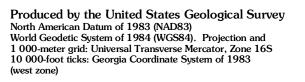
U.S. National Grid 100,000-m Square ID

FB GB


Grid Zone Designation 16S

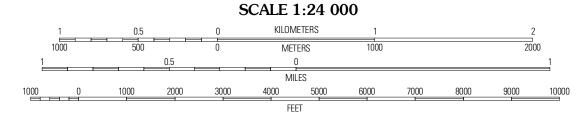
1° 11′ 21 MILS

4° 7′ 73 MILS

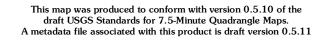


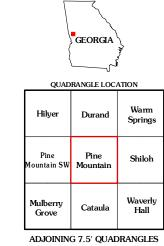
Imagery	NAIP, July 2009
Roads	©2006-2010 Tele Atlas
Names	GNIS, 2009
Hydrography	National Hydrography Dataset, 2009
Contours	National Elevation Dataset, 2008











47'30"



PINE MOUNTAIN, GA

2011

84°45'