

84°22'30"

Produced by the United States Geological Survey North American Datum of 1983 (NAD83) World Geodetic System of 1984 (WGS84). Projection and 1 000-meter grid: Universal Transverse Mercator, Zone 16S 10 000-foot ticks: Georgia Coordinate System of 1983 (west Zone) zone)

4° 58´ 88 MILS

<u>1° 27 ′</u> 26 MILS

U.S. National Grid

100,000-m Square ID


GB

Grid Zone Designatio 16S

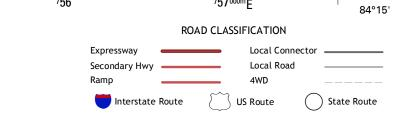
This map is not a legal document. Boundaries may be generalized for this map scale. Private lands within government reservations may not be shown. Obtain permission before entering private lands.

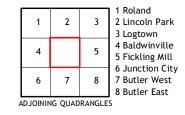
ImageryNAIP, December	2015
Roads U.S. Census Bureau, 2015 -	2016
NamesGNIS,	2016
HydrographyNational Hydrography Dataset,	2015
ContoursNational Elevation Dataset,	2008
BoundariesMultiple sources; see metadata file 1972 -	2016

Wetlands......FWS National Wetlands Inventory 1977 - 2014



This map was produced to conform with the National Geospatial Program US Topo Product Standard, 2011. A metadata file associated with this product is draft version 0.6.19





GEORGIA

QUADRANGLE LOCATION

PRATTSBURG, GA 2017

NSN. 7643016361942 NGA REF NO. USGSX24K36349