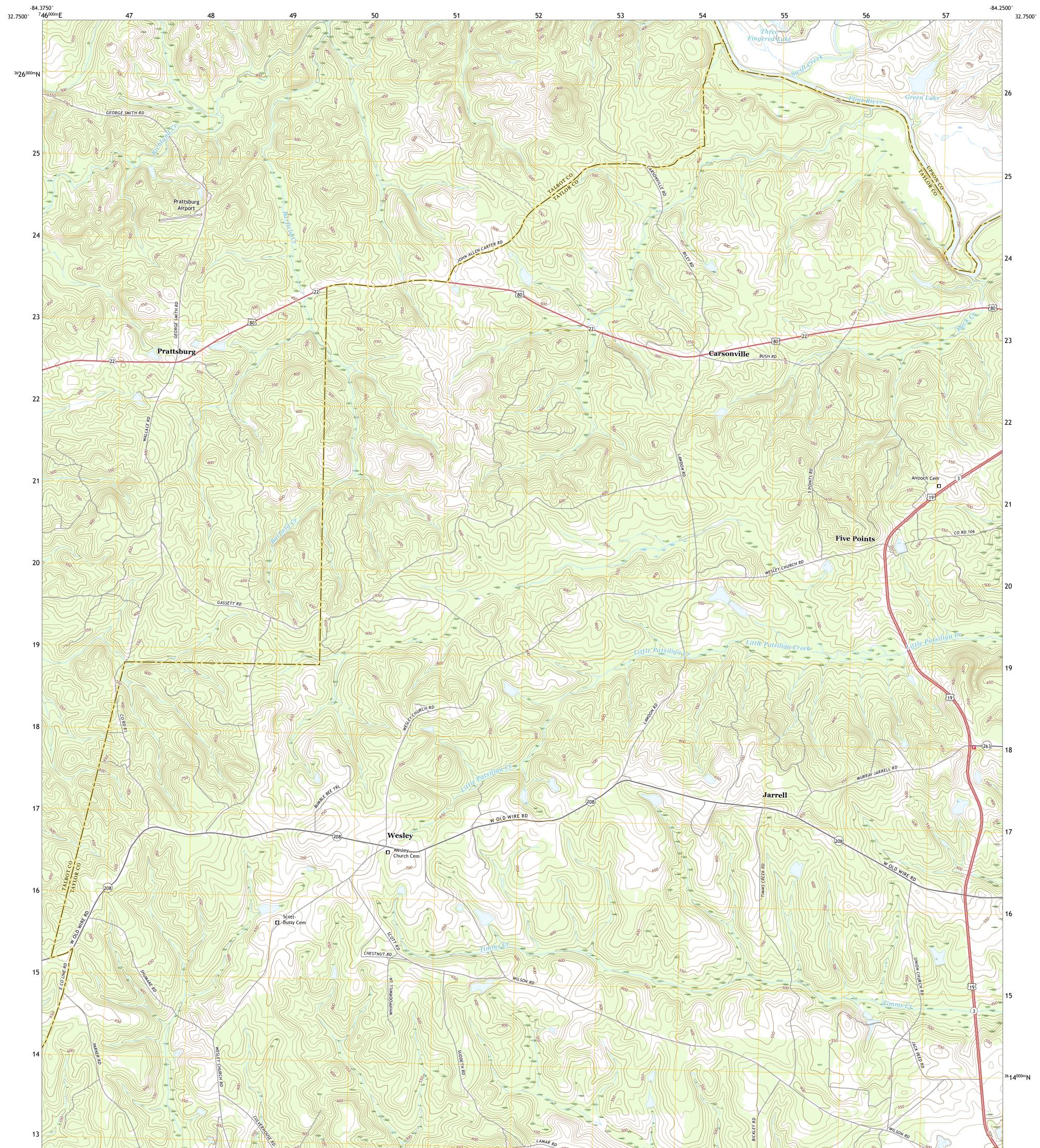





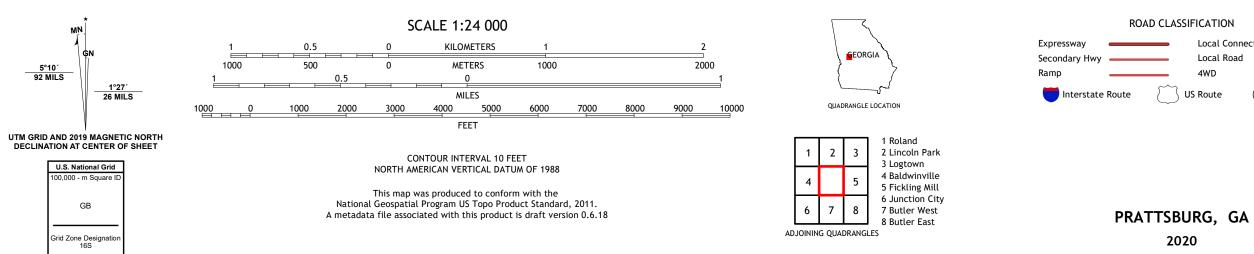
PRATTSBURG QUADRANGLE GEORGIA 7.5-MINUTE SERIES





**Produced by the United States Geological Survey** North American Datum of 1983 (NAD83) World Geodetic System of 1984 (WGS84). Projection and 1 000-meter grid:Universal Transverse Mercator, Zone 16S This map is not a legal document. Boundaries may be generalized for this map scale. Private lands within government reservations may not be shown. Obtain permission before entering private lands.

.....NAIP, September 2017 - December 2017 U.S. Census Bureau, 2017 ......GNIS, 1979 - 2020 ......National Hydrography Dataset, 2002 - 2019 .....National Elevation Dataset, 2008 .....Multiple sources; see metadata file 2018 - 2019 Imagery.... Roads..... Names..... Hydrography..... Contours..... Boundaries.....M Wetlands... ..FWS National Wetlands Inventory Not Available



## NSN. 7 6 4 3 0 1 6 3 6 1 9 4 2 NGA REF NO. US GS X 2 4 K 3 6 3 4 9

Local Connector

\_\_\_\_

State Route

Local Road

4WD