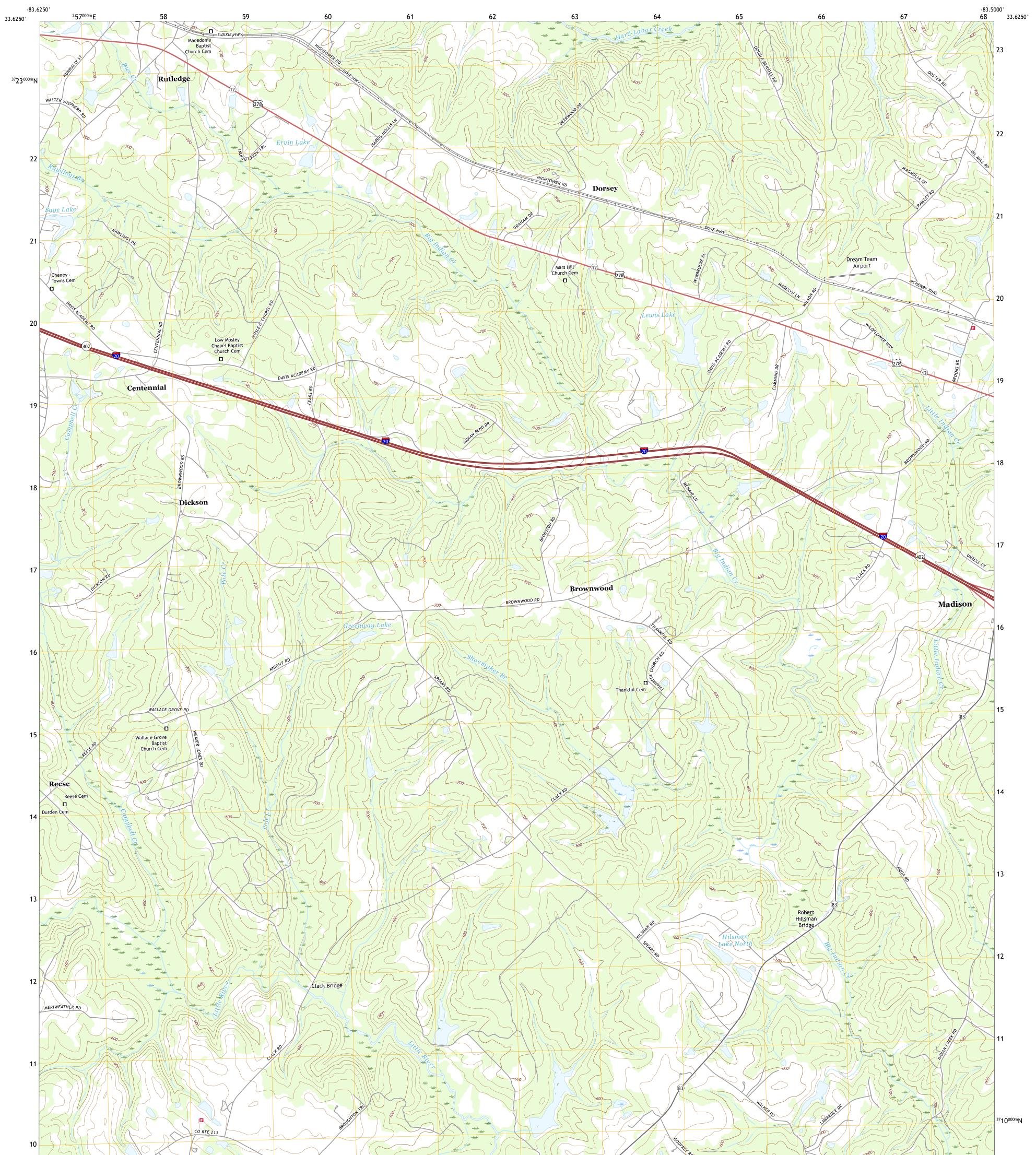
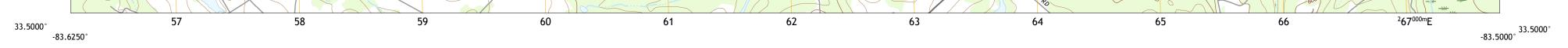


## U.S. DEPARTMENT OF THE INTERIOR U.S. GEOLOGICAL SURVEY



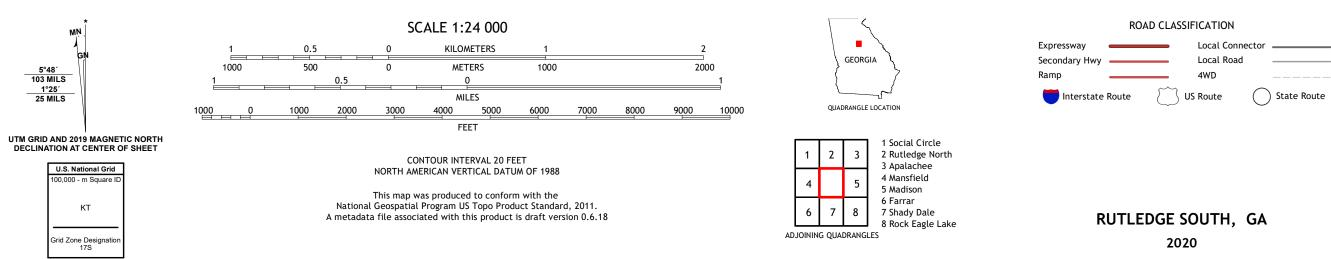
RUTLEDGE SOUTH QUADRANGLE GEORGIA - MORGAN COUNTY 7.5-MINUTE SERIES





Produced by the United States Geological Survey North American Datum of 1983 (NAD83) World Geodetic System of 1984 (WGS84). Projection and 1 000-meter grid:Universal Transverse Mercator, Zone 175 This map is not a legal document. Boundaries may be generalized for this map scale. Private lands within government reservations may not be shown. Obtain permission before entering private lands.

.....NAIP, September 2017 - December 2017 U.S. Census Bureau, 2017 ......GNIS, 1979 - 2020 ......National Hydrography Dataset, 1899 - 2019 .....National Elevation Dataset, 2009 - 2012 .....Multiple sources; see metadata file 2018 - 2019 Imagery.... Roads..... Names..... Hydrography..... Contours.... Boundaries.... ..FWS National Wetlands Inventory Not Available Wetlands...



## NSN. 7 6 4 3 0 1 6 3 6 1 9 9 9 9 05 6 NGA REF NO. US GS X 2 4 K 3 9 0 5 6

\_\_\_\_