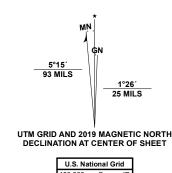


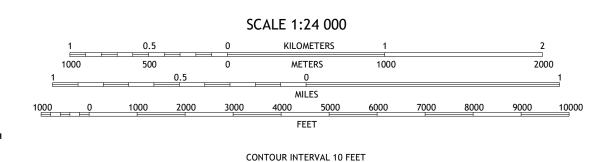
33.8750°

-84.5000°



GC

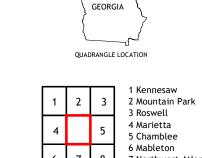
Grid Zone Designati 16S



NORTH AMERICAN VERTICAL DATUM OF 1988

This map was produced to conform with the National Geospatial Program US Topo Product Standard, 2011.

A metadata file associated with this product is draft version 0.6.18



ADJOINING QUADRANGLES

-84.3750° 33.8750°