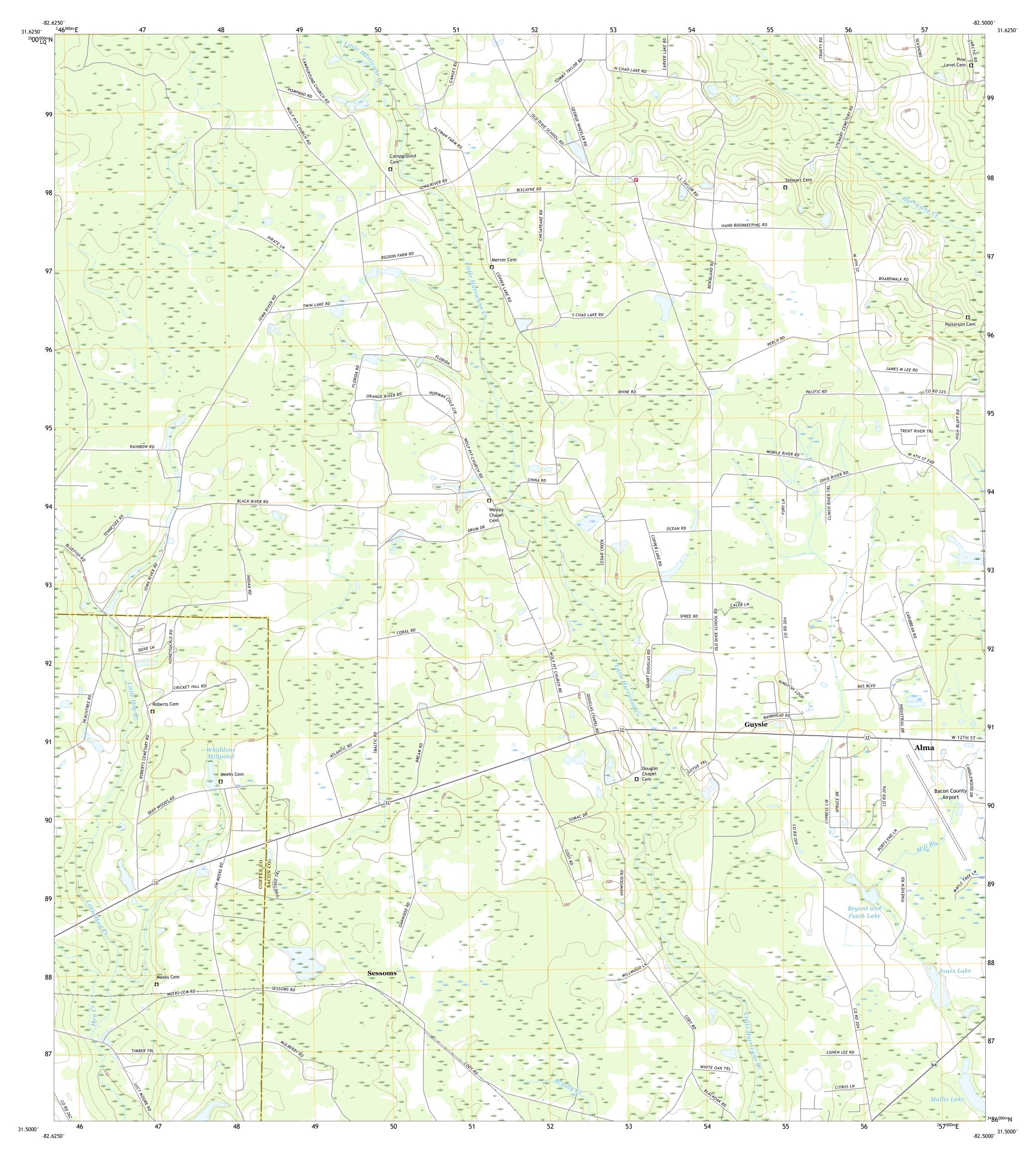
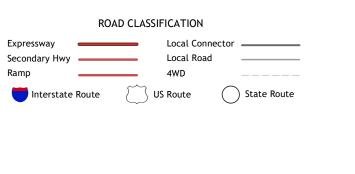
The National US

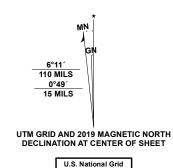
U.S. DEPARTMENT OF THE INTERIOR U.S. GEOLOGICAL SURVEY





Produced by the United States Geological Survey

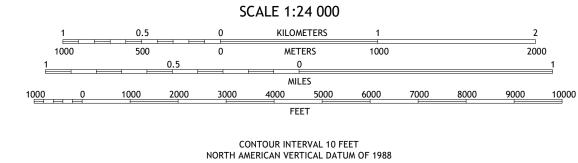
North American Datum of 1983 (NAD83) World Geodetic System of 1984 (WGS84). Projection and 1 000-meter grid:Universal Transverse Mercator, Zone 17R



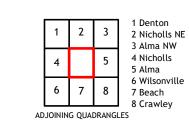
LR

LQ

Grid Zone Designation



This map was produced to conform with the National Geospatial Program US Topo Product Standard, 2011. A metadata file associated with this product is draft version 0.6.18



GEORGIA

QUADRANGLE LOCATION