

33°15'

83°37'30"


## Produced by the United States Geological Survey North American Datum of 1983 (NAD83) World Geodetic System of 1984 (WGS84). Projection and 1 000-meter grid: Universal Transverse Mercator, Zone 17S 10 000-foot ticks: Georgia Coordinate System of 1983 (west zone)

<sup>2</sup>56

This map is not a legal document. Boundaries may be generalized for this map scale. Private lands within government reservations may not be shown. Obtain permission before entering private lands.

ImageryNAIP, December 2015	
Roads U.S. Census Bureau, 2015 - 2016	
Roads within US Forest Service LandsFSTopo Data	
with limited Forest Service updates, 2012 - 2016	
NamesGNIS, 2016	
HydrographyNational Hydrography Dataset, 2015	
ContoursNational Elevation Dataset, 2012	
BoundariesMultiple sources; see metadata file 1972 - 2016	
WetlandsFWS National Wetlands Inventory 1977 - 2014	

<sup>2</sup>57



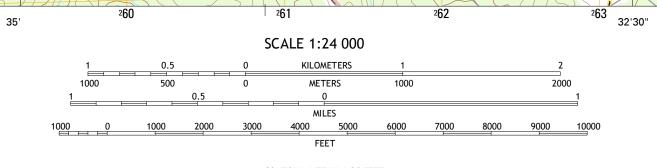
5° 34′ 99 MILS

1° 24′ 25 MILS

2**59** 

260<sup>2</sup>

2 470 000 FEET 258

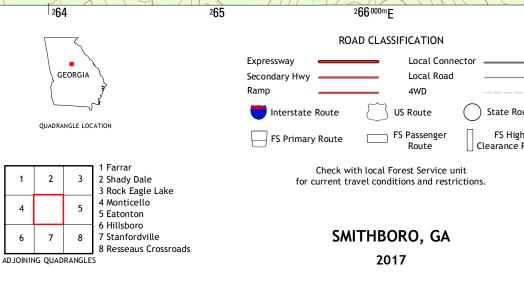


262

²61



This map was produced to conform with the National Geospatial Program US Topo Product Standard, 2011. A metadata file associated with this product is draft version 0.6.19



83°30'

\_\_\_\_

State Route

FS High Clearance Route