

83°52'30"

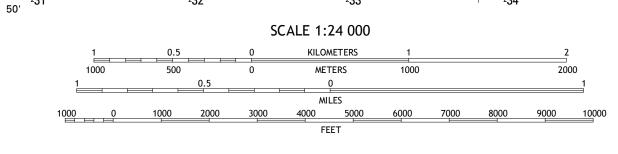
Produced by the United States Geological Survey North American Datum of 1983 (NAD83) World Geodetic System of 1984 (WGS84). Projection and 1 000-meter grid: Universal Transverse Mercator, Zone 17R 10 000-foot ticks: Georgia Coordinate System of 1983 (west

zone)

This map is not a legal document. Boundaries may be generalized for this map scale. Private lands within government reservations may not be shown. Obtain permission before entering private lands.

Imagery		NAIP,	Dec	ember	20)15
Roads U.S.	Cer	nsus Bui	eau,	2015 -	20)16
Names			(GNIS,	20)16
HydrographyNational	Hy	drograp	hy D	ataset,	20	015
ContoursNation	nal	Elevatio	on D	ataset,	20	008
BoundariesMultiple sources;	see	metada	ıta fil	le 1972	- 20)16

Wetlands......FWS National Wetlands Inventory 1977 - 2014



2**31**

<u>1° 28′</u> 26 MILS

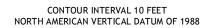
UTM GRID AND 2017 MAGNETIC NORTH DECLINATION AT CENTER OF SHEET

U.S. National Grid

100,000-m Square ID

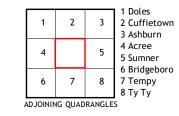
Grid Zone Designation **17R**

KR 3500



This map was produced to conform with the National Geospatial Program US Topo Product Standard, 2011. A metadata file associated with this product is draft version 0.6.19





GEORGIA

QUADRANGLE LOCATION

.

SYLVESTER, GA 2017

NSN. 7643016362085 NGA REF NO. US GS X 24 K 4 4 0 9 6