
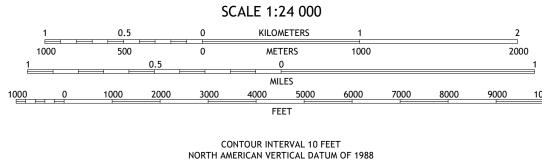


Produced by the United States Geological Survey
North American Datum of 1983 (NAD83)
World Geodetic System of 1984 (WGS84). Projection and
1 000-meter grid:Universal Transverse Mercator, Zone 17R

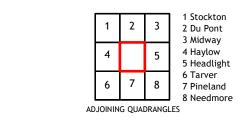


LQ

Grid Zone Designatio 17R



This map was produced to conform with the National Geospatial Program US Topo Product Standard.



QUADRANGLE LOCATION