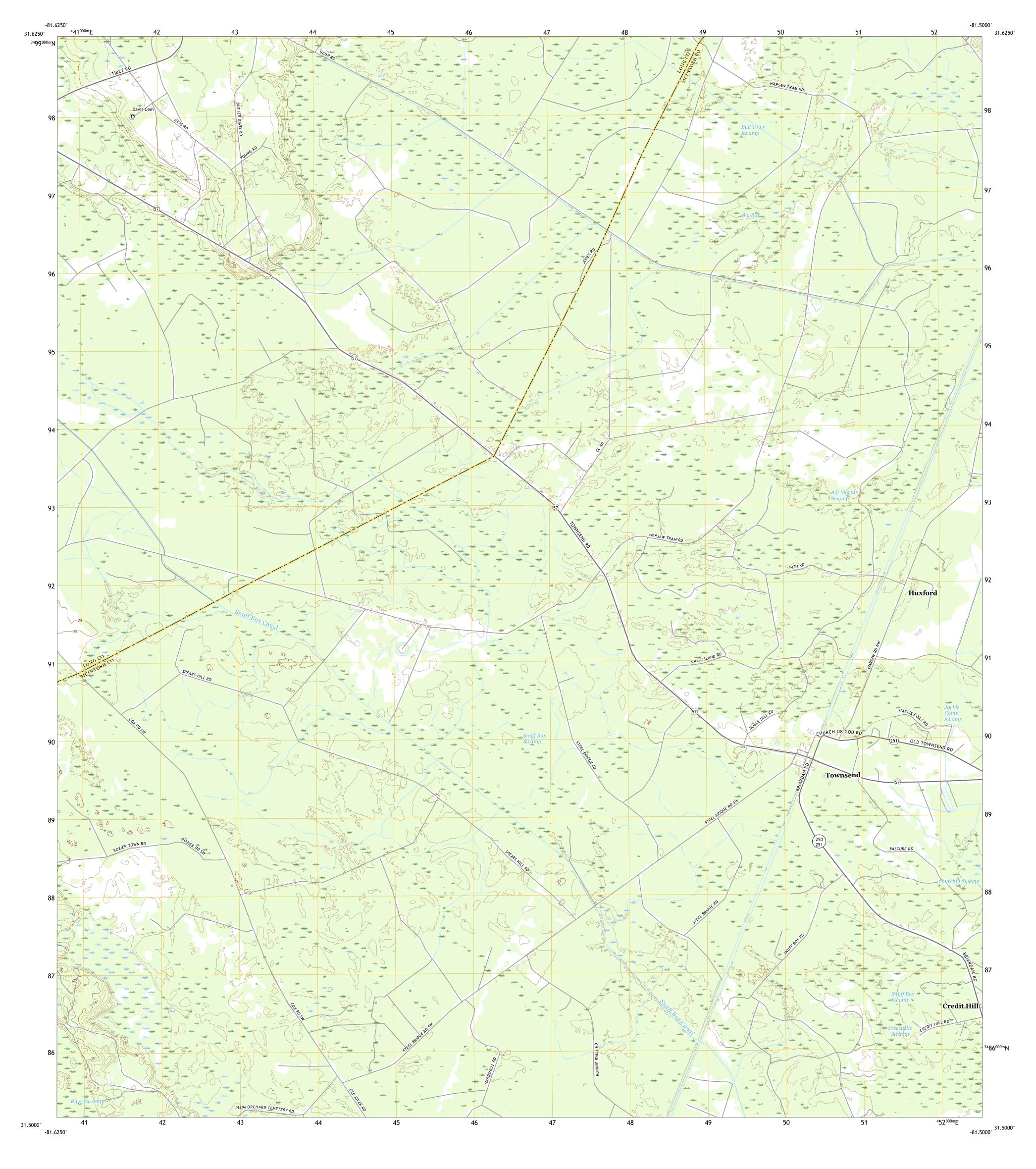
U.S. DEPARTMENT OF THE INTERIOR
U.S. GEOLOGICAL SURVEY






This map is not a legal document. Boundaries may be generalized for this map scale. Private lands within government reservations may not be shown. Obtain permission before entering private lands. Imagery..... Roads..... Names.... Hydrography..... Contours......Multiple

..FWS National Wetlands Inventory Not Available

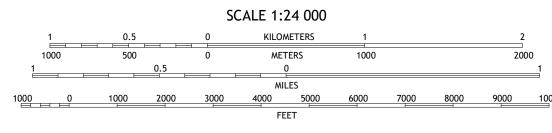
Produced by the United States Geological Survey
North American Datum of 1983 (NAD83)
World Geodetic System of 1984 (WGS84). Projection and
1 000-meter grid:Universal Transverse Mercator, Zone 17R

Wetlands....

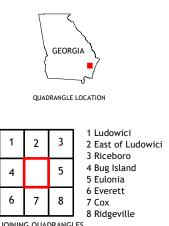


MQ

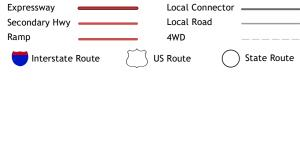
Grid Zone Designatio 17R







ADJOINING QUADRANGLES



ROAD CLASSIFICATION